1	Origin of ultramafic-mafic bodies on the Isles of Lewis and Harris (Scotland,
2	UK): constraints on the Archean–Paleoproterozoic evolution of the Lewisian
3	Gneiss Complex, North Atlantic Craton
4	
5	George L. Guice <sup>1</sup> , Sophie R. Miocevich <sup>2</sup> , Hannah S. R. Hughes <sup>3</sup> , Iain McDonald <sup>4</sup> , Kathryn M.
6	Goodenough <sup>5</sup> ; Michael R. Ackerson <sup>1</sup> ; John M. MacDonald <sup>6</sup> ; John W. Faithfull <sup>7</sup>
7	
8	<sup>1</sup> Department of Mineral Sciences, National Museum of Natural History, Smithsonian Institution, 10 <sup>th</sup> Street &
9	Constitution Avenue, Washington, D.C. 20560, USA
10	<sup>2</sup> Department of Earth Sciences, University of Cambridge, Downing Street, Cambridge, CB2 3EQ, UK
11	<sup>3</sup> Camborne School of Mines, College of Engineering, Mathematics & Physical Sciences, University of Exeter,
12	Penryn Campus, Penryn, Cornwall, TR10 9FE, UK
13	<sup>4</sup> School of Earth and Ocean Sciences, Cardiff University, Main Building, Park Place, Cardiff. CF10 3AT, UK
14	<sup>5</sup> British Geological Survey, The Lyell Centre, Research Avenue South, Edinburgh EH14 4AP, UK
15	<sup>6</sup> School of Geographical and Earth Sciences, University of Glasgow, Glasgow G12 8QQ, UK
16	<sup>7</sup> Hunterian Museum, University of Glasgow, University Avenue, Glasgow, G12 8QQ, UK
17	
18	*corresponding author: <u>GuiceG@si.edu</u>
19	
20	Keywords: Platinum-group elements; PGE; Metaperidotite; Metapyroxenite; Cratonization; Scourie
21	Dykes; Archean tectonics.

#### 22 ABSTRACT

23 The Lewisian Gneiss Complex (LGC) is a tonalite-trondhjemite-granodiorite (TTG)-dominated fragment 24 of the North Atlantic Craton (NAC) in northwest Scotland. End-member models describe the LGC as 25 representing either a continuous piece of Archean crust or up to 12 geologically distinct Archean 26 terranes, with interpretations sitting on a spectrum between these end-members. There is particular 27 uncertainty over the correlations between the Archean-Paleoproterozoic magmatic and 28 metamorphic events recorded by mainland part of the LGC and the part exposed on the Outer 29 Hebridean islands of Lewis and Harris. In this paper, we present the results of field mapping, 30 petrography, and major, trace and platinum-group element (PGE) bulk-rock geochemistry for four 31 ultramafic-mafic bodies in Lewis and Harris, namely: Maaruig, Loch Mhorsgail, Coltraiseal Mor and 32 Beinn a' Chuailean. We consider the effects of metamorphism and element mobility, their petrogenesis, and potential correlations with ultramafic-mafic rocks elsewhere in the LGC. Our data 33 34 indicate that the studied ultramafic-mafic rocks can be subdivided into two petrologically distinct 35 groups. Metaperidotites and metapyroxenites from Maaruig and Loch Mhorsgail are interpreted as 36 Archean (> 2.8 Ga) cumulates distinct from anything currently identified in the mainland LGC, with this 37 interpretation based on distinctive modal layering, a discordance with surrounding TTG gneiss, fractionated PGE patterns ( $[Pd/Ir]_{N} = 1.3-6.6$ ) and negative HFSE anomalies ( $[Nb/La]_{N} = 0.2-0.8$ ). 38 39 Metagabbronorites from Coltraiseal Mor and Beinn a' Chuailean, which also exhibit negative high field 40 strength-element (HFSE) anomalies ( $[Nb/La]_N = 0.2-0.7$ ) and show mildly fractionated ( $[Pd/Ir]_N = 1.2-0.7$ ) 41 2.8) PGE patterns, most likely represent deformed Paleoproterozoic dykes. These occurrences could 42 be correlatives of a suite of ca. 2.4 Ga mafic dykes exposed throughout the mainland LGC (the Scourie 43 Dykes), with the Outer Hebridean occurrences having experienced more intense Paleoproterozoic (Laxfordian) deformation/reworking. These interpretations suggest that the LGC lithologies of Lewis 44 45 and Harris were proximal to the mainland LGC's Central Region by the early Paleoproterozoic but 46 raises the possibility that they were distinct crustal blocks in the Mesoarchean.

#### 47 **1.0 INTRODUCTION**

The Lewisian Gneiss Complex (LGC) in northwest Scotland (Fig. 1a) is a fragment of tonalitetrondhjemite-granodiorite (TTG) Archean crust variably reworked during the Proterozoic (e.g., Wheeler et al., 2010). The Archean–Paleoproterozoic evolution of the LGC is described by competing models, including end-member interpretations whereby it is interpreted to represent: (a) a section of broadly continuous Archean crust that has been subsequently faulted to expose different crustal levels (Park and Tarney, 1987); or (b) up to 12 geologically unique terranes that assembled later, during the Proterozoic (Kinny et al., 2005 and references therein).

55 This regional debate, whereby interpretations sit on a spectrum between the two end-member models outlined above, reflects a broader discussion about the nature of Archean geodynamics and 56 57 the onset of plate tectonics (e.g., Kamber, 2015). While many envisage plate tectonics to have 58 commenced by the late Archean (ca. 2.8 Ga; de Wit et al., 1987; Furnes et al., 2007; Dhuime et al., 59 2015; Brown and Johnson, 2018; Cawood et al., 2018), others argue that key plate tectonic indicators 60 (e.g., blueschists and ophiolites) are absent in the Archean and rare in the Proterozoic, with this 61 geodynamic regime therefore not predominating on Earth until the Neoproterozoic (ca. 1.0–0.85 Ga; 62 Hamilton, 2003; Stern, 2005, 2008, 2020). Fundamentally, was Archean continental crust — such as 63 that preserved in the LGC — formed and assembled by processes akin to modern-style plate tectonics, 64 or was an alternative geodynamic regime, such as stagnant-lid tectonics, responsible (Bédard, 2013; 65 Debaille et al., 2013; Stern, 2016)?

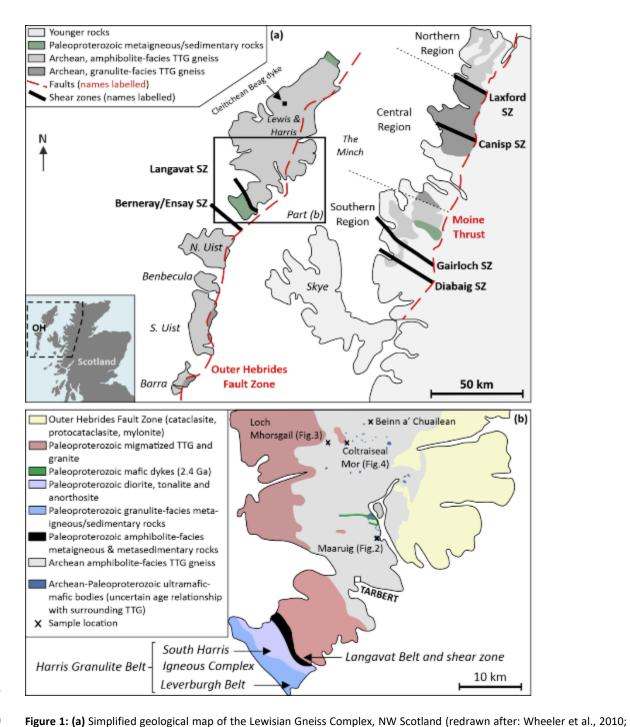
Much of the previous research on this topic in the LGC has focused on felsic lithologies (Kinny and Friend, 1997; Friend and Kinny, 2001; Love et al., 2010; Whitehouse and Kemp, 2010; MacDonald et al., 2013), with a smaller body of work considering the mafic rocks (e.g., Sills et al., 1982; Johnson et al., 2012; Guice et al., 2020; Fischer et al., 2021). In this paper, we focus on ultramafic–mafic lithologies, whose origin(s) can potentially be attributed to a wide-range of magmatic settings that have varied potential implications for broad-scale geodynamic processes predominant on Earth. For

example, the preservation of fragments of oceanic lithosphere — as suggested for a plethora of Archean–Proterozoic ultramafic complexes globally (Kusky et al., 2001, 2007; Anhaeusser, 2006; Furnes et al., 2007; Dilek and Polat, 2008; Ordóñez-calderón et al., 2009; Kisters and Szilas, 2012; Szilas et al., 2013; Grosch and Slama, 2017) — requires a different suite of magmatic and tectonic processes to that of komatiites or associated layered intrusions. In the latter case, the ultramafic rocks would have crystallized from a magma derived from high degrees of partial melting and became juxtaposed with the TTG gneiss, possibly via. "sagduction" (e.g., Johnson et al., 2016).

79 The temporal and petrogenetic relationship between ultramafic-mafic magmatism exposed in the 80 Scottish mainland (see Guice et al., 2020 and references therein) and Outer Hebridean portions of the 81 LGC also remains unresolved (Fettes and Mendum, 1987; Mason and Brewer, 2004). Some authors 82 have correlated the Archean-Paleoproterozoic rocks in the Outer Hebrides with those in mainland 83 Scotland (Fettes and Mendum, 1987), while others argue — in-line with the terrane model described 84 above — that they comprise several distinctive crustal blocks that amalgamated during the late 85 Paleoproterozoic (Kinny et al., 2005). In the latter scenario, the Outer Hebrides Fault Zone (OHFZ), 86 which is a north-northeast/south-southwest-trending structure that can be traced for 170 km along 87 the east coast of the Outer Hebridean islands of Barra, South Uist, Benbecula, North Uist and Lewis and Harris (Fig. 1a; Jehu and Craig, 1924, 1927, 1934; Cheadle et al., 1987; Imber et al., 1997), could 88 89 be a late Paleoproterozoic (ca. 1.6 Ga) suture (Friend and Kinny, 2001; Mason and Brewer, 2004; Kinny 90 et al., 2005; Love et al., 2010; Mason, 2016).

In this paper, we focus on four Outer Hebridean ultramafic–mafic bodies whose age(s) and origin(s) are enigmatic, namely Maaruig, Loch Mhorsgail, Coltraiseal Mor and Beinn a' Chuailean (Fig. 1b). For these localities, we present the results of field mapping and observations, petrography, and major, trace and platinum-group element (PGE) bulk-rock geochemistry. Using these data, we aim to: (a) establish age relations with the surrounding TTG gneiss; (b) consider the effects of metamorphism and element mobility; (c) discuss the likely origin(s) of the ultramafic–mafic bodies; (d) test the possible

- 97 correlations with ultramafic-mafic magmatism exposed in the mainland LGC; and (e) consider any
- 98 implications for the Archean–Paleoproterozoic evolution of the LGC.



99

Figure 1: (a) Simplified geological map of the Lewisian Gneiss Complex, NW Scotland (redrawn after: Wheeler et al., 2010;
 MacDonald and Goodenough, 2013). Abbreviations: SZ = shear zone; TTG = tonalite-trondhjemite-granodiorite. (b)

- 102 Geological map of the island of south Lewis and Harris, which is the focus of this study (redrawn after: Fettes et al., 1992).
- 103 The area represented is highlighted in part (a).

#### 104 2.0 GEOLOGICAL FRAMEWORK

105 The Archean–Paleoproterozoic LGC is a small fragment of the NAC that crops out on the Outer 106 Hebrides and the northwest Scottish mainland (Fig. 1a). The LGC predominantly comprises Archean, 107 amphibolite- to granulite-facies TTG gneiss, with minor ultramafic, mafic and metasedimentary 108 lithologies (Peach et al., 1907; Sutton and Watson, 1951; Fettes and Mendum, 1987; Wheeler et al., 109 2010). These lithologies, which have been subject to multiple phases of amphibolite–granulite-facies 110 metamorphism, are cross-cut by Paleoproterozoic mafic dykes (ca. 2.4–2.0 Ga; Teall 1885, Mason and 111 Brewer 2004, Davies and Heaman 2014) and Paleo- to Meso-proterozoic granitic-pegmatitic 112 intrusions (Dearnley, 1962; Davies et al., 1975; Fettes and Mendum, 1987; Park et al., 2002; Shaw et 113 al., 2016). Paleoproterozoic (ca. 2.2–1.9 Ga) belts comprising metasedimentary and meta-igneous 114 lithologies are also a minor component of the LGC; both in the mainland (e.g., Loch Maree Group; 115 Floyd et al. 1989) and Outer Hebrides (e.g., Harris Granulite Belt; Langavat Belt; Whitehouse and 116 Bridgwater 2001, Mason et al. 2004a, 2004b, Hollis et al. 2006, Mason 2016).

### 117 2.1 The Lewisian Gneiss Complex of mainland Scotland

118 Cropping out as a 125 km long, 20 km wide coastal strip (Fig. 1a), the mainland LGC is traditionally 119 subdivided into a granulite-facies Central Region and amphibolite-facies Northern and Southern 120 Regions (e.g., Wheeler et al. 2010 and references therein). The pyroxene-bearing gneisses of the 121 Central Region have been previously interpreted as representing deeper crustal levels than the 122 hornblende-bearing gneisses of the Northern and Southern Regions (Park and Tarney, 1987). 123 Geochronological studies — generally involving U-Pb dating of zircon from the TTG gneisses — have 124 revealed a geographically diverse suite of protolith and metamorphic ages for these lithologies (Kinny and Friend, 1997; Friend and Kinny, 2001; Love et al., 2004, 2010; Kinny et al., 2005). One 125 126 interpretation of these data, which represents the alternate end-member to the traditional 127 subdivision described above, is that the mainland LGC comprises six distinct "terranes" that have 128 unique Archean histories and were tectonically juxtaposed during the Proterozoic (e.g., Kinny et al.

2005). Although the number, extent and significance of individual terranes remains a matter for
discussion (e.g., Fischer et al., 2021), the Laxford and Gairloch Shear Zones (Fig. 1a) are generally
accepted as major crustal boundaries (Park, 2005; Goodenough et al., 2010, 2013).

132 A broad magmatic and metamorphic chronology is relatively well constrained for the Central Region 133 of the mainland LGC (Fig. 2). The igneous protoliths of the TTG gneisses crystallized between 3.1 and 134 2.7 Ga (Kinny and Friend, 1997; Friend and Kinny, 2001; Love et al., 2004; Whitehouse and Kemp, 2010; MacDonald et al., 2013, 2015). This was followed by a granulite-amphibolite-facies 135 136 tectonothermal episode between 2.7 and 2.5 Ga (Taylor et al., 2020), whereby the lower crust could have been at high temperature and melt-bearing for more than 200 m.y.. This protracted 137 138 tectonothermal episode has also been interpreted as two discrete metamorphic events (e.g., Fischer 139 et al. 2021 and references therein): known locally as the granulite-facies Badcallian (ca. 2.7 Ga; Evans 140 and Lambert, 1974; Barnicoat, 1983; Cartwright et al., 1985; Corfu et al., 1994; Andersen et al., 1997; 141 Corfu, 1998; Barooah and Bowes, 2009; Crowley et al., 2015; Feisel et al., 2018) and granulite- to amphibolite-facies Inverian (ca. 2.5 Ga Beach, 1973, 1974; Corfu et al., 1994; Whitehouse and Kemp, 142 143 2010). The Badcallian–Inverian structures are cross-cut by a suite of mafic dykes, largely emplaced 144 2.42–2.38 Ga, which are known locally as the Scourie Dykes (Teall, 1885; Peach et al., 1907; Sutton 145 and Watson, 1951; Davies and Heaman, 2014; Hughes et al., 2014). Dyke emplacement was followed 146 by multiple greenschist- to amphibolite-facies metamorphic events in the late Paleoproterozoic (ca. 147 1.9–1.6 Ga) — collectively referred to as the Laxfordian (Beach, 1974; Beach et al., 1974; Goodenough 148 et al., 2010, 2013).

149

# 2.1.1 Archean ultramafic, mafic and metasedimentary rocks in the mainland LGC

Ultramafic–mafic complexes occur throughout the granulite-facies Central Region, ranging from cmscale pods to km-scale complexes (O'Hara, 1961; Bowes et al., 1964, 1966; Davies, 1974; Rollinson and
Windley, 1980; Sills et al., 1982; Rollinson and Gravestock, 2012; Johnson et al., 2016; Guice et al.,
2018a, 2018b, 2020). The relative proportions of the ultramafic and mafic rocks vary dramatically
between individual complexes, with some containing no ultramafic rocks and others comprising

155 almost entirely these lithologies (Guice, 2019). With some exceptions, the ultramafic portions are 156 generally metapyroxenite-dominated, form the stratigraphic base of individual occurrences and 157 display primary magmatic layering (Sills, 1981; Sills et al., 1982; Guice et al., 2018a, 2020). The mafic 158 portions of these complexes are predominantly mesocratic- to melanocratic (rarely leucocratic), 159 comprise variable portions of garnet, plagioclase, orthopyroxene, clinopyroxene and amphibole 160 (Johnson et al., 2012, 2016), and sometimes preserve relict magmatic layering (Sills, 1981; Sills et al., 161 1982; Guice et al., 2018a, 2020). Some of these occurrences — notably in the Laxford Shear Zone (Fig. 162 1a), are spatially associated with quartz-feldspar-biotite-(garnet) gneisses that could be interpreted as 163 metamorphosed sedimentary or volcanogenic lithologies (Beach et al., 1974; Cartwright et al., 1985; 164 Goodenough et al., 2010, 2013; Johnson et al., 2016).

165 These ultramafic-mafic complexes have previously been the subject of wide-ranging interpretations, 166 including their formation as: (1) the remnants of an early (possibly oceanic) crust that pre-dates the 167 TTG protoliths (Sills, 1981); (2) fragments of one or more layered intrusions (Bowes et al., 1964; Guice et al., 2018a, 2020); (3) accreted oceanic crust (Park and Tarney, 1987); (4) fragments of Archean 168 169 mantle (Guice et al., 2020); or (5) sagducted remnants of one or more greenstone belt(s) (Johnson et 170 al., 2016). Recent studies have suggested that these lithologies may reflect more than one origin 171 (Rollinson and Gravestock, 2012; Johnson et al., 2016; Guice et al., 2018a, 2020), and possibly record 172 multiple phases of temporally distinct ultramafic-mafic magmatism (Guice et al., 2020).

Based on field mapping, petrographic characteristics, and bulk-rock major, trace and platinum group element geochemistry, Guice et al. (2020) subdivided these mainland Archean ultramafic–mafic complexes into two groups: (1) a large group of distinctly layered bodies, interpreted as representing ca. 2.8 Ga layered intrusions; and (2) a smaller group of peridotite-rich bodies that are generally massive (weakly layered in places), likely pre-date the TTG and record a more enigmatic, possibly mantle origin. Unlike the layered ultramafic–mafic bodies, which display consistent concordance between TTG gneissosity, lithological contacts and layering in the ultramafic–mafic rocks, the second

- group of ultramafic bodies occur as discordant, elliptical-shaped pods dominated by metaperidotite
  (Faithfull et al., 2018; Guice et al., 2020). Note that this "layered" vs. generally massive "peridotitic"
  distinction is made for the Archean ultramafic–mafic complexes in the mainland LGC throughout this
- 183 paper (Fig. 2).

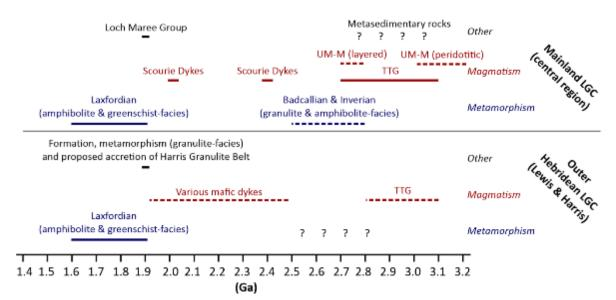


Figure 2: Timeline detailing the major magmatic and metamorphic events currently recognized the mainland (Central Region)
 and Outer Hebridean (Lewis and Harris; often referred to as the Tarbert Terrane) portions of the LGC. Dashed lines represent
 moderate uncertainty. Question marks represent high uncertainty. See text for references.

## 188 2.1.2 Paleoproterozoic Scourie Dykes in the mainland LGC

189 The Scourie Dykes are a suite of steeply-dipping northwest/southeast to east/west-trending mafic 190 dykes that mostly intruded between 2.42 and 2.38 Ga (Davies and Heaman, 2014), with a smaller group of ca. 2.0 Ga occurrences also identified (Heaman and Tarney, 1989). Individual dykes are up to 191 192 100 m wide, display sharp contacts with the surrounding TTG and, although they are most widespread 193 in the Central Region, exist in all 3 regions of the mainland LGC (Sutton and Watson, 1951; Weaver 194 and Tarney, 1981). Based on the primary mineral assemblages, the Scourie Dykes of the Central Region (Fig. 1) can be subdivided into several groups (Tarney, 1963; Weaver and Tarney, 1981; Tarney and 195 Weaver, 1987; Hughes et al., 2014): (1) a texturally and mineralogically homogenous dolerite suite — 196 comprising 90-95 % of the total dykes exposed in the mainland LGC - that is composed of 197 198 amphibolitized clinopyroxene, plagioclase, hornblende, quartz and biotite, with accessory magnetite,

ilmenite, pyrite, pyrrhotite and apatite; (2) a picrite suite, containing olivine, orthopyroxene and
clinopyroxene phenocrysts, alongside interstitial plagioclase, minor phlogopite, and accessory
chromite, magnetite, ilmenite and pyrite; and (3) an olivine gabbro suite, comprising orthopyroxene,
clinopyroxene, olivine, plagioclase, hornblende and minor phlogopite, alongside accessory magnetite,
ilmenite, pyrite and pyrrhotite.

204 The restriction of the most Mg-rich dykes (the picrite suite) to the Central Region has been used to 205 suggest that these magmas did not ascend to the mid-crustal levels represented by the Northern and 206 Southern Regions (Hughes et al., 2014). As has been documented for multiple extension-related 207 Paleoproterozoic dykes swarms globally (e.g., Sandeman and Ryan, 2008; Stepanova and Stepanov, 208 2010), the Scourie Dykes display negative high field strength element (HFSE) anomalies, alongside 209 enrichments in the large ion lithophile elements (LILE: e.g., Th and the light rare earth elements; 210 Hughes et al., 2014). Modelling by Hughes et al. (2014) suggested that this geochemical signature 211 reflects partial melting of sub-continental lithospheric mantle (SCLM), which had been metasomatized 212 either during shallow-angle subduction in the NAC or by carbonatite-induced metasomatism (Yaxley 213 et al., 1991).

# 214 **2.2 The Lewisian Gneiss Complex of the Outer Hebrides**

The OHFZ separates the LGC of the Outer Hebrides into "eastern gneisses" and "western gneisses" 215 216 (Dearnley, 1962; Fig. 1). The eastern gneisses, which have been most intensely deformed in north 217 Lewis, are often correlated with the mainland LGC, with rocks in southeast Barra preserving evidence for granulite-facies "Badcallian" (see Section 2.1) metamorphism at 2.73 Ga (Fettes and Mendum, 218 219 1987; Kinny et al., 2005; MacDonald and Goodenough, 2013). Proposed correlations between the 220 Archean–Paleoproterozoic geology of the western gneisses and the mainland LGC (e.g., Dearnley 221 1962, Fettes and Mendum 1987) are more controversial, with some authors interpreting the OHFZ as 222 representing a key suture in the Paleoproterozoic amalgamation of the LGC (e.g., Imber et al. 2002, 223 Kinny et al. 2005).

224 West of the OHFZ, the LGC of Lewis and Harris (often referred to as the "Tarbert Terrane") 225 predominantly comprises ca. 3.1–2.8 Ga, amphibolite-facies TTG gneiss (Jehu and Craig 1927, 1934, 226 Dearnley 1962, Soldin 1978, Fettes and Mendum 1987, Friend and Kinny 2001, Mason et al. 2004a), 227 with these rocks cross-cut by mafic (Paleoproterozoic) dykes (Mason and Brewer 2004, Davies and 228 Heaman 2014). These lithologies are pervasively affected by a late Paleoproterozoic (1.9–1.6 Ga) 229 amphibolite-facies metamorphic event correlated with the Laxfordian of the mainland LGC (see 230 Section 2.1; Fig. 2) that resulted in local migmatization of the TTG gneiss and the intrusion of granites 231 and pegmatites (Dearnley, 1962; Davies et al., 1975; Shaw et al., 2016). Also present are late Archean 232 to mid-Paleoproterozoic metasedimentary and metaigneous lithologies. This includes the Harris 233 Granulite Belt and Langavat Belt in south Harris (Dearnley 1963, Cliff et al. 1983, Baba 1998, 1999, Whitehouse and Bridgwater 2001, Mason et al. 2004a, Hollis et al. 2006, Kelly et al. 2008, Mason 234 235 2016), and the Ness Assemblage in northernmost Lewis (Coward et al., 1969; Watson, 1969; 236 Whitehouse, 1990).

237 The Harris Granulite Belt (Fig. 1b) is composed of two broadly defined components: (1) the Leverburgh 238 Belt, which predominantly comprises psammitic and pelitic metasedimentary rocks, alongside minor 239 mafic rocks, ultramafic rocks, chert and marble; and (2) the South Harris Igneous Complex, which is 240 dominated by tonalite, metagabbro and anorthosite, with minor ultramafic rocks and trondhjemite 241 pegmatites (Dearnley, 1963). The Harris Granulite Belt experienced 1.9 Ga, granulite-facies 242 metamorphism (T  $\ge$  900°, P  $\le$  12.5 kbar; Baba 1998, 1999, Hollis et al. 2006) not experienced by the 243 TTG gneiss of Lewis and Harris, and is interpreted as an accreted island arc terrane (Whitehouse and 244 Bridgwater 2001, Mason et al. 2004b).

The Langavat Belt, which separates the South Harris Igneous Complex from the TTG gneisses (Fig. 1b), contains highly deformed felsic orthogneiss and metasedimentary rocks, alongside minor mafic and ultramafic rocks, and pelitic metasedimentary rocks. Although its precise origin is enigmatic (Mason et al. 2004a), the Langavat Belt is related to the emplacement of the Harris Granulite Belt (Kelly et al.

2008; Mason 2012). It has not experienced granulite-facies metamorphism, with Archean zircons from
the metasedimentary rocks suggesting that they could have been derived from the TTG gneisses to
the north (Mason et al. 2004a).

### 252 2.2.1 Ultramafic–mafic rocks in Lewis and north Harris

The ultramafic–mafic rocks in Lewis and Harris appear as < 0.5 km<sup>2</sup>, variably deformed/dismembered 253 254 lenses and remnants within both the TTG gneiss and Langavat Belt (Dearnley, 1962, 1963; Dearnley 255 and Dunning, 1967; Myers and Lisle, 1971; Cliff et al., 1998; Mason and Brewer, 2004). Some 256 occurrences cross-cut the gneissose foliation of the surrounding TTG, while others display 257 concordance with this fabric and have more uncertain age relationships (Dearnley and Dunning, 1967; 258 Mason and Brewer, 2004). Based on the preserved mineral assemblages, textures and grain sizes, 259 these ultramafic-mafic bodies have been subdivided into two groups (Dearnley, 1962; Myers and 260 Lisle, 1971): (1) mafic rocks — comprising < 0.5 cm diameter clinopyroxene and hornblende "clots" 261 surrounded by a plagioclase-dominated groundmass — that show relatively uniform textures and no 262 evidence for layering or chilled margins; and (2) coarse-grained, commonly layered ultramafic-mafic 263 rocks, comprising olivine, orthopyroxene, clinopyroxene, plagioclase and hornblende in variable 264 proportions, alongside minor chromite and phlogopite. The latter, relatively coarse-grained and more ultramafic group are less common, but are distinctive in the field, typically displaying light brown 265 266 weathered surfaces (Dearnley, 1962; Myers and Lisle, 1971).

Several authors have considered all of the ultramafic–mafic rocks to represent deformed mafic dykes that can likely be correlated with the Scourie Dykes of the mainland LGC (Dearnley, 1962; Myers and Lisle, 1971; Davies et al., 1975; Fettes and Mendum, 1987; Cliff and Rex, 1989). This hypothesis is supported by comparable relict igneous textures and by the age of one ultramafic–mafic body on the island of Lewis — the Cleitichean Beag Dyke — which has been dated at 2.41 Ga using U-Pb zircon geochronology (Davies and Heaman, 2014). In this scenario, the general preservation of ultramafic– mafic rocks as small, < 0.5 km<sup>2</sup> remnants would reflect the variable deformational effects of the

Laxfordian metamorphic event. Moreover, the ultramafic occurrences could represent co-magmatic
plutonic complexes that intruded deeper crustal levels than the predominantly mafic Scourie Dykes
(Dearnley, 1962).

277 More recent studies have shown that the ultramafic-mafic bodies may record more than one 278 magmatic event. Based on U-Pb zircon geochronology, some of the ultramafic-mafic bodies in Harris 279 (north of the Langavat shear zone and south of Tarbert; Fig. 1b) have been suggested to be a suite of 280 mid-Paleoproterozoic mafic dykes (Mason and Brewer, 2004). It has been speculated that this 281 represents a period of extension — prior to the accretion of the ca. 1.9 Ga Harris Granulite Belt — that 282 could be correlated with the ca. 2.05 Ga Kangamiut dykes in the Greenlandic portion of the NAC 283 (Mason and Brewer, 2004). It has also been suggested that some of the concordant and more 284 ultramafic bodies may represent another group of ultramafic-mafic bodies that could be older than 285 the TTG gneiss (Mason and Brewer, 2004).

# 286 **3.0 MAPPING AND FIELD RELATIONSHIPS**

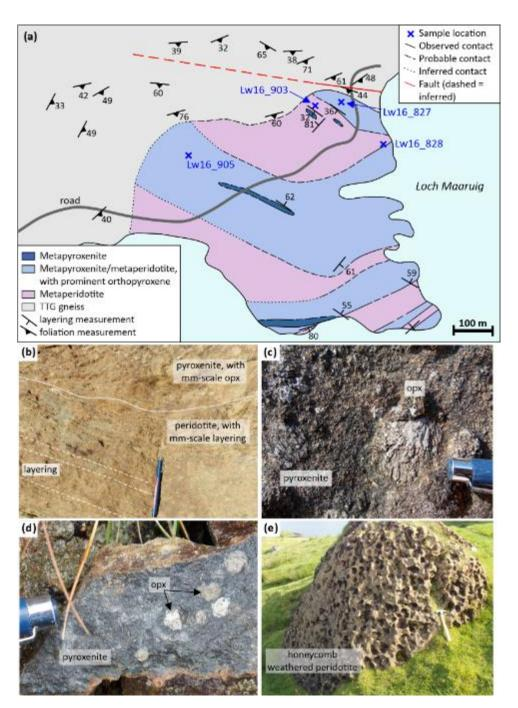
Three ultramafic–mafic bodies were mapped and subject to detailed field observations and sampling, namely: Maaruig (Section 3.1); Loch Mhorsgail (Section 3.2); and Coltraiseal Mor (Section 3.3). A fourth locality — Beinn a' Chuailean — was also subject to field observations and sampling (see Section 4.0), but was not mapped due to its comparably small size, limited outcrop, and time constraints during fieldwork. It should also be noted that the "meta" prefix is applied to all rock names used throughout this paper, as all four ultramafic–mafic bodies have been subject to amphibolite-facies metamorphism and associated hydrothermal alteration.

## 294 3.1 Maaruig

The Maaruig Complex (Myers and Lisle, 1971) forms an elliptical-shaped, 0.6 km x 0.5 km body comprising metapyroxenite and metaperidotite, with localized metre-scale occurrences of metaolivine-gabbro (Fig. 3a). The ultramafic rocks are extremely prominent, forming distinctive brown

298 outcrops that stand proud of the relatively flat and poorly-exposed surrounding TTG gneiss. Our 299 mapping subdivides the Maaruig Complex into the following units: metapyroxenite (with minor 300 metaperidotite) displaying prominent, mm- to cm-scale orthopyroxene grains; metapyroxenite (with 301 minor metaperidotite) without the prominent orthopyroxene; and honeycomb-weathered 302 metaperidotite that sometimes contains mm- to cm-scale pyroxene oikocrysts (containing olivine and 303 spinel-group mineral chadocrysts). All units commonly contain mm-scale phlogopite. The contacts 304 between metapyroxenite without prominent orthopyroxene and other units are generally sharp, 305 whilst the contacts between metapyroxenite with prominent orthopyroxene and metaperidotite vary 306 from sharp to gradational on the meter-scale. Decimetre-scale, east-west-trending layering can be 307 traced across the mapped area, which is consistent with cm-scale layering observed in individual 308 outcrops (Fig. 3b). The orthopyroxene-bearing metapyroxenite exhibits dark grey to brown weathered 309 surfaces, with 5-40 mm diameter orthopyroxenes which are weathering-resistant relative to the 310 groundmass (Fig. 3c-d). Metaperidotite displays brown weathered surfaces and honeycomb 311 weathering, with individual voids generally 5–10 cm in diameter (Fig. 3e). The orthopyroxene-poor 312 metapyroxenite, which exhibits dark grey weathered surfaces, comprises 1-2 mm diameter olivine 313 and pyroxene grains.

314 The TTG gneiss displays a mm-scale gneissose foliation that exhibits generally moderate dips and is 315 defined by variation in the modal abundance of quartz, feldspar and amphibole (minor mica is also 316 present). The contacts between the ultramafic rocks and surrounding TTG gneiss are obscured by 317 vegetation, with no outcrop-scale, cross-cutting relationships observed. The gneissose foliation in the 318 TTG is consistently parallel to the margins of the ultramafic-mafic complex, but there is some 319 discordance between the map-scale layering, outcrop-scale layering and complex margins, most 320 notably in the northeast of the mapped area (Fig. 3a). Rare plagioclase is noted in the ultramafic rocks 321 close to some contacts with TTG gneiss, with this feature best observed on the foreshore in the 322 northeast of the mapped area (Fig. 3a).



324

325 Figure 3: (a) Geological map of the Maaruig Complex. See Fig. 1b for its location in southern Lewis. (b-e) Field photographs

detailing the typical field relationships displayed by the ultramafic rocks. Hammer length = 33 cm; pen length = 13.5 cm.

# 327 3.2 Loch Mhorsgail

328 The ultramafic rocks of the Loch Mhorsgail Complex — exposed over an area of < 0.5 km<sup>2</sup> and 329 described here for the first time — occur as small (generally meter- to decimeter-scale), low-lying 330 outcrops located on the shore and islands of Loch Mhorsgail, with minor outcrops inland to the NW 331 of Loch Mhorsgail (Fig. 4a-b). Contacts with the surrounding TTG gneiss are not exposed, but the 332 gneissose foliation in the TTG is generally parallel to the layering in the ultramafic rocks where exposed 333 (Fig. 4a–b). Despite this, there exists some map-scale discordance between the layering and gneissose 334 foliation (specifically on the NE shore of the loch; Fig. 4a-b), but the nature of these contacts (i.e., 335 whether they are tectonic or primary) is unclear. Given both this and the relatively poor exposure, the 336 lateral continuity of the ultramafic rocks is uncertain, with two possible interpretations presented in 337 Figure 4.

338 The Loch Mhorsgail Complex contains both metapyroxenite (dark-grey weathered surfaces) and 339 metaperidotite (brown weathered surfaces), with individual outcrops exhibiting modal layering that 340 is also defined by the diameter of orthopyroxene grains (Fig. 4c-f). Boundaries between individual 341 layers range from sharp to gradational (over 5–10 cm), with an outcrop-scale example detailed in 342 Figure 4c. Metapyroxenite, which exhibits dark grey to brown weathered surfaces, contains prominent 0.5–4.0 cm diameter orthopyroxene grains alongside rare, mm-scale phlogopite grains. 343 344 Metaperidotite, which commonly displays honeycomb-weathered textures similar to those at Maaruig 345 (Fig. 3e), also contains prominent, mm-to cm-scale orthopyroxene and rare phlogopite.

346 The TTG gneiss is composed of feldspar, quartz, amphibole and biotite in varied proportions, with 347 amphibole and mica commonly comprising > 30 % of the mineral assemblage observed in hand 348 specimen. The gneissose foliation, which occurs on the mm-scale and reveals cm- to m-scale isoclinal 349 folds in places, generally displays moderate to steep dips towards the east that are broadly parallel 350 with the trend of the ultramafic-mafic body (Fig. 4). TTG gneiss outcrops also commonly exhibit cm-351 to m-scale mafic layers/pods, with their spatial distribution detailed in Figure 4. Such layers, which are 352 consistently wrapped by the TTG foliation, predominantly comprise amphibole and plagioclase, with 353 garnet preserved in the centre of larger occurrences. Restricted to the TTG, quartz-feldspar 354 pegmatites occur on the cm- to m-scale, and exhibit grain-sizes ranging from 3–10 cm diameter. The

pegmatites occur with increasing frequency/size with increasing proximity to the ultramafic–TTG
 contact and contain cm scale biotite mica within ~ 10m of the contact. Moreover, these pegmatites
 are generally concordant with the TTG foliation, but locally cross-cut it.

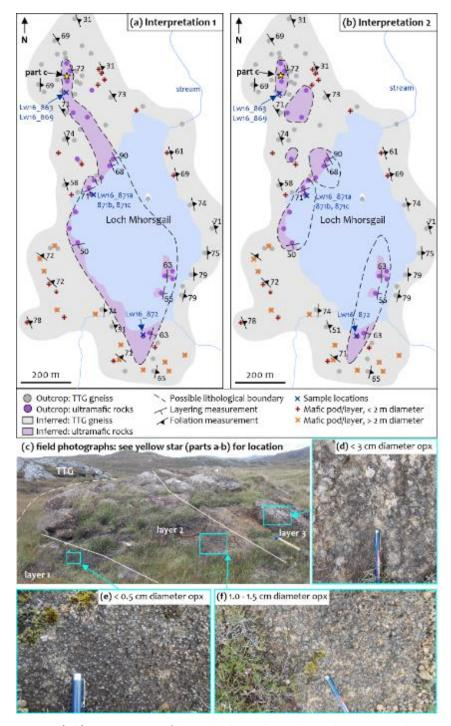


Figure 4: (a-b) Exposure maps of the Loch Mhorsgail Complex, with two potential interpretations for the lateral extent of the ultramafic body. See Fig. 1b for its location in Lewis. (c) Field photograph detailing the outcrop-scale layering shown by the Loch Mhorsgail Complex. (d-f) Smaller-scale field photographs detailing the grain size variation shown by different layers shown in (c). Note: the different mapping style (relative to Figures 3, 5) used to account for the two possible interpretations.

# 363 3.3 Coltraiseal Mor

364 Ultramafic-mafic rocks at Coltraiseal Mor occur as three elliptical-shaped bodies that stand proud of 365 the generally low-lying and poorly-exposed TTG gneisses (Fig. 5a). The largest ultramafic-mafic body 366 is approximately 220 m x 160 m, while the smaller bodies are < 50 m diameter. The ultramafic–mafic 367 rocks show dark-grey weathered surfaces that often show cm-scale pockmarks (Fig. 5b) and comprise 368 pyroxene (predominantly orthopyroxene), olivine and plagioclase in variable proportions, alongside 369 minor phlogopite (Fig. 5c). Subtle layering is present in rare outcrops, but no systematic variation in 370 modal mineral proportions is identified across the mapped area. The TTG is of similar character to that 371 described at nearby Loch Mhorsgail (Fig. 1b). The contacts between the ultramafic-mafic bodies and 372 the surrounding TTG gneiss are not exposed, with the TTG foliation consistently parallel to the margins of the largest ultramafic-mafic body. Decimetre- to meter-scale pods/layers of mafic material rarely 373 374 occur in the TTG gneiss, alongside common quartz-feldspar-biotite pegmatites.




Figure 5: (a) Geological map of the Coltraiseal Mor ultramafic body. See Fig. 1b for its location in Lewis. (b-c) Field
 photographs detailing the weathered and fresh surfaces of the ultramafic rocks.

#### 378 4.0 SAMPLES AND ANALYTICAL METHODOLOGY

379 A total of 15 samples were collected for this study, with 13 samples from the mapped ultramafic-380 mafic bodies at Maaruig (n=4), Loch Mhorsgail (n=6) and Coltraiseal Mor (n=3). An additional 2 381 samples were collected from the ultramafic-mafic body at Beinn a' Chuailean (see Fig. 1b for location 382 in Lewis). Brief field observations of Beinn a' Chuailean qualitatively suggests it is similar to the 383 exposures at Coltraiseal Mor (Section 3.3). Sample locations are provided in Table 1 and Figures 3–5. 384 Further to thin sectioning, all samples were crushed and their major- and trace-element bulk-rock 385 geochemistry analyzed. Thirteen of the samples also underwent PGE and Au bulk-rock geochemical 386 analysis, with the methodologies employed described below.

### 387 4.1 Bulk-rock geochemistry: Major and trace elements

In preparation for bulk-rock geochemical analysis, weathered surfaces were removed using a diamond-bladed rock-saw, before samples were crushed using a Mn-steel jaw-crusher and ground using an agate ball mill at Cardiff University. Powdered samples were then ignited (at ~900°C) for 2 hours, with loss-on-ignition (LOI) determined gravimetrically.

392 A sample mass of 0.1 g was accurately weighed and mixed with 0.6 g of Li metaborate flux in a Claisse 393 Pt-Rh crucible (see McDonald and Viljoen 2006). Approximately 0.5 mL of a Li iodide solution was 394 added as a non-wetting agent, before the mixture was fused over a propane burner on an automated 395 Claisse FLUXY fusion system. The mixture was dissolved in a Teflon beaker containing 50 ml of 4 % 396 HNO<sub>3</sub>, before the solution was spiked with 1 mL of a 100 ppm Rh spike solution (for use as an internal standard) and made up to 100 mL with 18.2 M $\Omega$  de-ionised water. Samples were then analyzed for 397 398 major and trace elements using a Thermo iCAP 7000 series ICP-OES and Thermo X Series 2 ICP-MS (for 399 solution analyses) respectively. Standard reference materials (SDO-1 and MRG1) and blanks were 400 prepared and analyzed using the same method and instrumentation, with the sample material 401 omitted for the blanks. Accuracy was constrained by analysis of international standard reference 402 materials MRG1 and SDO-1, with precision (reported as the 2se – standard error) constrained by 403 conducting duplicate analyses of selected unknown samples (LW16\_900 and LW16\_905; see404 supplementary material).

# 405 **4.2 Bulk-rock geochemistry: platinum-group elements and gold**

406 All samples were prepared by Ni sulphide fire assay followed by Te co-precipitation, with the full 407 method described by Huber et al. (2001) and McDonald and Viljoen (2006). Typically, 7.5 g of 408 powdered sample was mixed with 7.5 g of silica, 6 g of Na<sub>2</sub>CO<sub>3</sub>, 12 g of sodium tetraborate decahydrate 409 (borax), 0.9 g of sulfur and 1.1 g of carbonyl-purified Ni. After thoroughly mixing the reagents with the 410 unknown material, the samples were transferred to fire clay crucibles and fired at 1050°C for 90 411 minutes. The resulting sulphide buttons were dissolved using concentrated HCl, with co-precipitation achieved using Te and SnCl<sub>2</sub>. The filtered residues were digested using 4 ml of concentrated HCl and 3 412 413 ml of concentrated HNO<sub>3</sub> in 15 ml Saville screw-top Teflon vials. After the residue had dissolved, liquid 414 contents were transferred to 50 ml volumetric flasks spiked with a 2.5 ppm Tl spike, for use as an 415 internal standard. Samples were made up to 50 ml with 18.2 M $\Omega$  deionized water. Solutions were 416 analyzed for PGE and Au using a Thermo X Series 2 ICP-MS (for solution analyses) at Cardiff University. 417 Standard reference material (TDB1) and blanks were prepared and analyzed using the methodology 418 described above, with accuracy and precision (reported as the 2se – standard error) constrained by 419 the analysis of the international standard reference TDB1 (see supplementary material).

420 **5.0 RESULTS** 

#### 421 **5.1 Petrography**


### **422** *5.1.1 Maaruig*

The four Maaruig samples (Fig. 6a–b), which classify as metaperidotite and metapyroxenite (based on modal mineral proportions; see Table 1), comprise olivine, orthopyroxene, clinopyroxene, amphibole and spinel-group minerals, with accessory phlogopite. Olivine occurs as 0.3–3.5 mm diameter, subhedral to anhedral grains that show limited alteration. Congruent with field observations (Section

3), orthopyroxene occurs as large, 3–14 mm diameter anhedral to subhedral grains. These grains
commonly contain inclusions of anhedral, 0.2 mm diameter oxide phases and < 0.5 mm diameter</li>
silicate minerals (predominantly olivine, with rarer amphibole). Clinopyroxene is rare, occurring as
0.3–1.5 mm diameter subhedral grans that are amphibolitized, most notably along cleavage planes.
Amphibole occurs as subhedral to euhedral, 0.1–0.8 mm in diameter grains that commonly show 120°
triple junctions and appear to replace pyroxene. Spinel group minerals — classified as Al-chromite and
picotite, with rare Fe-chromite and chromite — are 40–300 µm diameter and euhedral to subhedral.

**434** *5.1.2 Mhorsgail* 

435 The six Loch Mhorsgail rocks (Fig. 6c–d), which classify as metaperidotite and metapyroxenite and 436 show slightly more visible alteration (to fine-grained amphibole) than the Maaruig rocks, comprise 437 olivine, orthopyroxene, clinopyroxene, amphibole, and spinel group minerals in varied proportions 438 (see Table 1), with accessory phlogopite, plagioclase, ilmenite, apatite and dolomite. Olivine forms 439 0.4–3.5 mm diameter grains that are subhedral to anhedral. Anhedral orthopyroxene grains are 3.5– 440 15.0 mm in diameter and, like those at Maaruig, contain  $\mu$ m-scale spinel inclusions and mm-scale 441 silicate inclusions (comprising olivine and amphibole). Clinopyroxene, which occurs rarely as cores 442 rimmed by clusters of finer-grained amphibole, is subhedral and 1.0–1.5 mm in diameter. Amphibole 443 is generally 0.1–1.0 mm in diameter and subhedral, with 120° triple junctions common, particularly 444 between smaller grains. Plagioclase occurs rarely, forming anhedral grains 1.0–1.5 mm in diameter. 445 Phlogopite occurs rarely as an accessory phase in some thin sections, forming elongate, pleochroic 446 grains that are euhedral to subhedral and up to 1.5 mm in diameter. Spinel group minerals — classified 447 as Al-chromite and picotite, with rare Fe-chromite and chromite — are 40–300  $\mu m$  diameter and 448 euhedral to subhedral.



450 Figure 6: Crossed-polarised light (XPL) photomicrographs for the Maaruig (a-b), Loch Mhorsgail (c-d), Coltraiseal Mor (e-f)
451 and Beinn a' Chuailean (g-h) complexes. Abbreviations: amf = amphibole; cpx = clinopyroxene; ol = olivine; opx =
452 orthopyroxene; ph = phlogopite; pl = plagioclase. White scale bar = 1 mm. See main text for full petrographic descriptions
453 (Section 5.1).

#### 454 5.1.3 Coltraiseal Mor

455 The three Coltraiseal Mor rocks (Fig. 6e–f), which classify as metagabbronorite, comprise olivine, 456 orthopyroxene, clinopyroxene, amphibole, plagioclase and phlogopite in varied proportions, with 457 accessory pyrrhotite, apatite, pyrite and Cr-spinel. Olivine is subhedral to anhedral and 0.3–2.5 mm in 458 diameter. Orthopyroxene is subhedral to anhedral, 1.0–3.2 mm in diameter and occasionally displays 459 weak pleochroism. Where present, clinopyroxene is subhedral to anhedral and < 3.2 mm in diameter, 460 with common alteration to fine-grained ( $\mu$ m-scale) amphibole. Amphibole also occurs as 0.5–2.5 mm 461 diameter, subhedral grains that show common 120° triple junctions. Highly pleochroic phlogopite is 462 0.1–2.0 mm diameter and anhedral, with subhedral plagioclase generally 0.8–2.5 mm in diameter.

#### 463 5.1.4 Beinn a' Chuailean

464 The two Beinn a' Chuailean rocks (Fig. 6g-h), which classify as meta-olivine gabbronorite and 465 metagabbronorite, comprise olivine, orthopyroxene, clinopyroxene, amphibole, plagioclase and 466 phlogopite, with accessory ilmenite, apatite, Cr-spinel and pyrite. Olivine, which is 0.3-2.5 mm in diameter and anhedral to subhedral, appears to cluster in specific parts of thin sections. 467 468 Orthopyroxene is 0.8–6.5 mm in diameter and subhedral, with some fine-grained alteration to 469 amphibole restricted to cleavage planes. Clinopyroxene occasionally preserves relic twinning and 470 zoning, with grains typically 0.8–3.0 mm in diameter and subhedral. Plagioclase is anhedral to 471 subhedral and 0.5–2.5 mm in diameter, while phlogopite is 0.2–3.5 mm in diameter and anhedral.

## 472 **5.2 Bulk-rock geochemistry**

Table 2 presents the major and trace element geochemistry of all samples analyzed in this study, alongside key normalized trace element ratios. To assess potential correlations, our data are compared to comparatively well-defined phases of ultramafic–mafic magmatism recorded in the mainland LGC's Central Region (see Section 2.1). Specifically, we compare these data to: (i) a suite of Paleoproterozoic mafic dykes, known as the "Scourie Dykes" (Hughes et al., 2014); (ii) a large group of distinctly layered Archean ultramafic–mafic rocks (Guice et al. 2018b, 2020); and (iii) a smaller, more

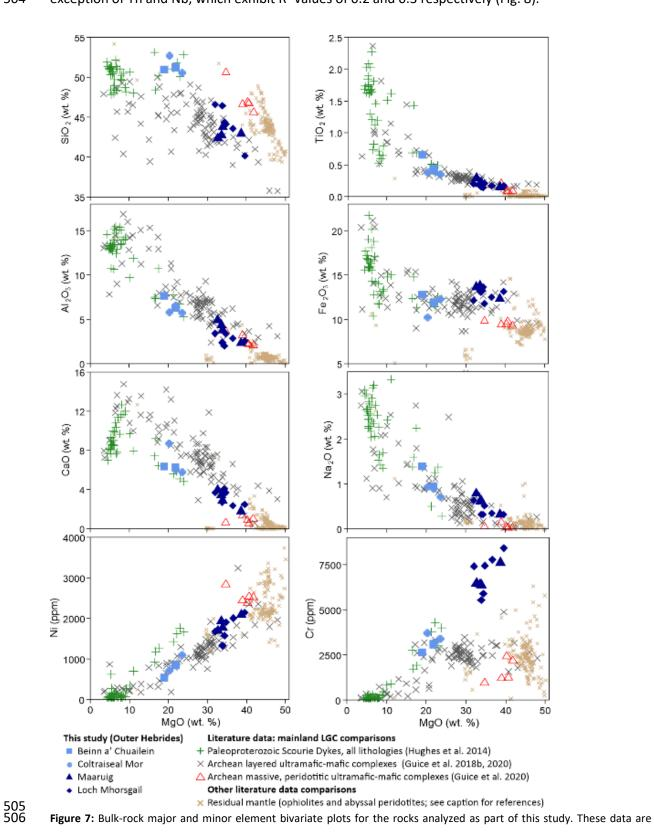
enigmatic group of generally massive, peridotitic Archean ultramafic–mafic rocks (Guice et al. 2020).
For descriptions of these phases of ultramafic–mafic magmatism, see Section 2.1. All LGC comparison
data were collected using the same sample preparation procedures at Cardiff University (see Section
4) as for the present study. Also included for comparison — as an end-member — are global residual
mantle rocks sampled from ophiolites and as oceanic peridotites (Godard et al., 2000, 2008; Paulick
et al., 2006).

# 485 5.2.1 Major elements

486 The analyzed Outer Hebrides samples form two groups based on their MgO and SiO<sub>2</sub> contents, with 487 this distinction correlating with sample location. The Maaruig and Loch Mhorsgail samples are more 488 MgO-rich, containing 32-40 wt. % MgO and 40-47 wt. % SiO<sub>2</sub>, while the Beinn a' Chuailean and 489 Coltraiseal Mor samples are less MgO-rich, containing 19–24 wt. % MgO and 51–53 wt. % SiO<sub>2</sub>. This 490 geochemical distinction between the four localities can also be seen for most other major and minor 491 elements (Fig. 7). Collectively, the Outer Hebridean samples form broadly linear trends on bivariate plots (Fig. 7), with MgO showing a strong negative correlation ( $R^2 = \ge 0.7$ ) with SiO<sub>2</sub>, TiO<sub>2</sub>, Al<sub>2</sub>O<sub>3</sub>, CaO 492 493 and  $Na_2O$ , a moderate negative correlation ( $R^2 = 0.4-0.7$ ) with  $K_2O$ , a strong positive correlation with Ni and Cr, and a weak positive correlation ( $R^2 = 0.1-0.4$ ) with Fe<sub>2</sub>O<sub>3</sub>. A notable feature is the strong Cr 494 495 enrichment shown by the Maaruig and Loch Mhorsgail samples relative to other analyzed samples 496 and comparison data, which correlates with the higher modal percentages of spinel-group minerals 497 (see Section 5.1; Table 1).

#### **498** *5.2.2 Trace elements*

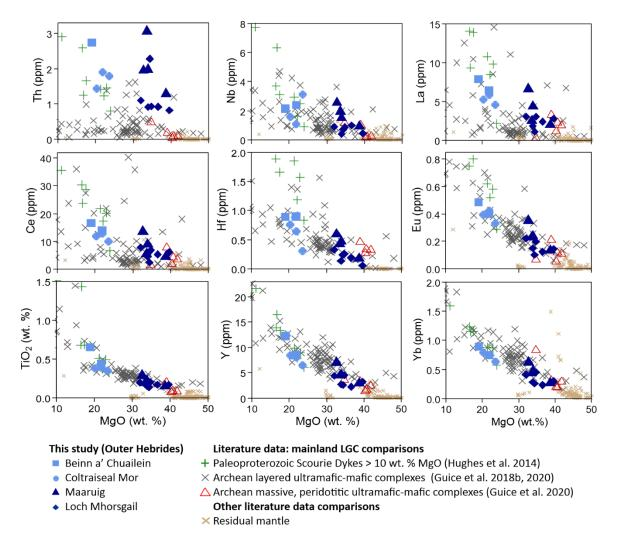
Figure 8 details the trace element compositions of the studied samples according to their MgO contents. The relatively MgO-poor samples from Coltraiseal Mor and Beinn a' Chuailean are generally enriched in trace elements relative to the MgO-rich samples from Maaruig and Loch Mhorsgail, but there is overlap in the absolute concentrations of all trace elements (Fig. 8). When considered



503 collectively, the two groups form broadly linear trends for most trace elements ( $R^2 > 0.6$ ), with the 504 exception of Th and Nb, which exhibit  $R^2$  values of 0.2 and 0.3 respectively (Fig. 8).

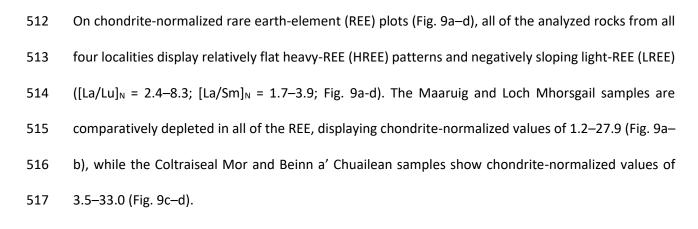
507 compared to the Paleoproterozoic Scourie Dykes and Archean ultramafic–mafic bodies exposed in the mainland LGC (see

508 figure for references), and to residual mantle rocks (data from: Paulick et al. 2006, Godard et al. 2000, 2008).



509

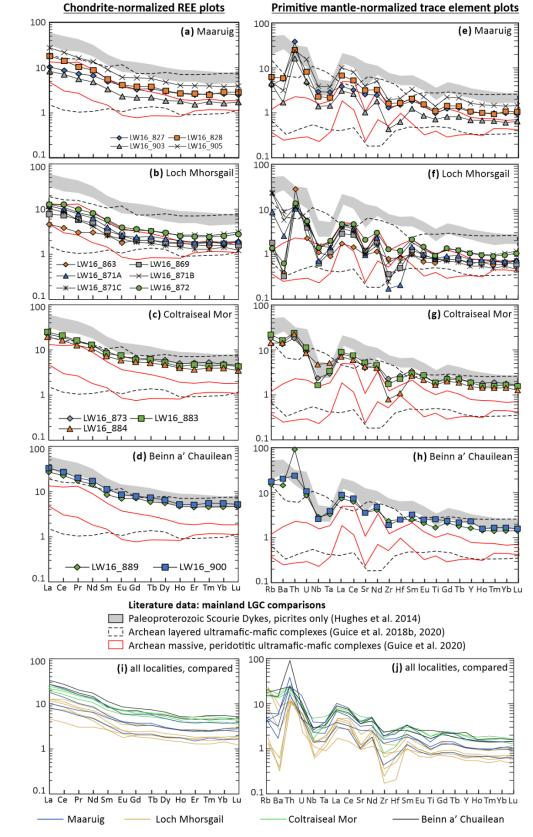
Figure 8: Bivariate plots detailing the trace element compositions of the studied ultramafic–mafic rocks, plotted against MgO.
For data visualization purposes, the x axis is clipped to include the 10–50 wt. % MgO range.



518 On primitive mantle-normalized trace element plots (Fig. 9e–h), the analyzed rocks from the Maaruig 519 and Loch Mhorsgail Complexes show negatively sloping patterns ( $[Th/Yb]_N = 11.5-48.8$ ), prominent 520 negative Nb-Ta anomalies ( $[Nb/La]_N = 0.2-0.8$ ), weak negative Zr-Hf-Ti anomalies and normalized abundances ranging from 0.2 to 38.5 (Fig. 9e–f). The analyzed samples from the Beinn a' Chuailean and Coltraiseal Mor localities also show negatively sloping trace element patterns ([Th/Yb = 10.1– 85.4), prominent negative Nb-Ta anomalies ([Nb/La]<sub>N</sub> = 0.2–0.7) and weak negative Zr-Hf-Ti anomalies, but are relatively enriched in all trace elements, with primitive mantle-normalized trace element abundances range from 0.8–144.6 (Fig. 9g–h). These data are also visualized on several bivariate plots (Fig. 10), which is a simpler visualization of the trace-element variation described in full by the normalized plots.

### 528 5.2.3 Platinum-group elements (PGE) and gold (Au)

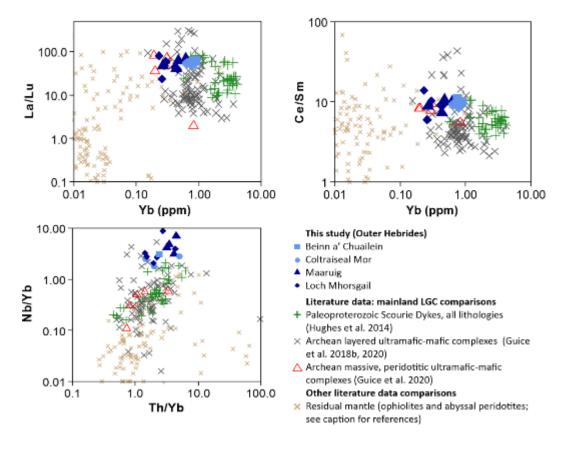
529 On chondrite-normalized PGE (+Au) diagrams, the Maaruig Complex samples (n=2) display 530 fractionated patterns ([Pd/Ir]<sub>N</sub> = 5.8–6.6 ), with flat Pd-group PGE (Pt, Pd, Rh; PPGE) and fractionated, 531 positively sloping Ir-group PGE (Os, Ir, Ru; IPGE; Fig. 11a). The majority of Loch Mhorsgail samples 532 (*n=6*) display flat to mildly fractionated chondrite-normalized PGE patterns ( $[Pd/Ir]_{N} = 1.3-4.1$ ), with 533 one sample having an overall negative slope ( $[Pd/Ir]_N = 0.2$ ). They also define positive IPGE patterns 534 and flat to negatively sloping PPGE (Fig. 11b). The Coltraiseal Mor samples (n=3) have flat to mildly 535 fractionated chondrite-normalized PGE patterns ([Pd/Ir]<sub>N</sub> = 1.2–2.8), with flat to positively sloping IPGE 536 and negatively to positively sloping PPGE (Fig. 11c). The Beinn a' Chuailean samples (n=2) define mildly 537 fractionated patterns ([Pd/Ir]<sub>N</sub> = 1.8–2.8), with positively sloping IPGE and flat PPGE (Fig. 11d). These 538 data are further visualized on the Ir versus chondrite-normalized Pd/Ir plot (Fig. 12). The Outer 539 Hebridean samples show moderate scatter, with Ir contents ranging from 0.4 to 2.4 ppb, and Pd/Ir 540 ratios ranging from 0.2 to 8.3.



542 Figure 9: Chondrite-normalized (McDonough and Sun, 1995) REE plots (left-hand column) and primitive mantle-normalized

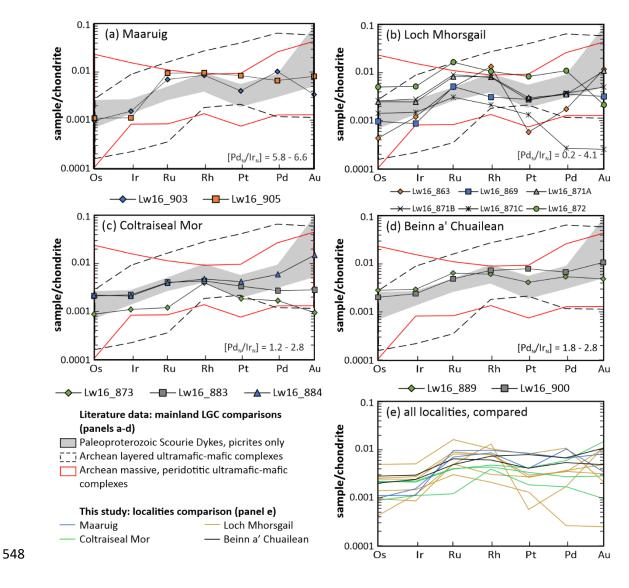
543 (McDonough and Sun, 1995) trace element plots (right-hand column) for the Maaruig (a–b), Loch Mhorsgail (c–d), Coltraiseal

544 Mor (e–f) and Beinn a' Chuailean (g–h) ultramafic–mafic bodies. (i–j) Comparison of all localities.



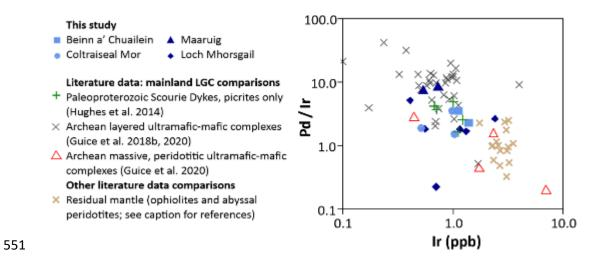
546 Figure 10: Yb versus La/Lu (a), Yb versus Ce/Sm (b) and Nb/Yb versus Th/Yb (c) bivariate plots for the rocks analyzed as part

of this study. Residual mantle rocks data: Paulick et al. (2006), Godard et al. (2000, 2008).



549 **Figure 11:** Chondrite-normalized (Lodders, 2003) platinum-group element (PGE) + Au plots for the analyzed ultramafic rocks.

550 References as in Fig. 9.



552 Figure 12: Ir versus Pd/Ir for the analyzed ultramafic rocks from the Outer Hebrides.

#### 553 5.3 Comparisons with existing datasets

554 One end-member interpretation for ultramafic remnants in Archean cratons is that they represent 555 fragments of ophiolitic mantle, with ophiolitic hypotheses proposed for a plethora of Archean-556 Paleoproterozoic ultramafic-mafic complexes globally (Kusky et al., 2001, 2007; Anhaeusser, 2006; 557 Furnes et al., 2007; Polat et al., 2008; Grosch and Slama, 2017). The Maaruig, Loch Mhorsgail, Coltraiseal Mor and Beinn a' Chuailean complexes exhibit geochemical characteristics distinct from 558 559 this field. The major and minor-element compositions show no overlap with the ophiolitic mantle and 560 abyssal peridotites field on bivariate plots (Fig. 7); trace element compositions are enriched by several 561 orders of magnitude relative to those of residual mantle rocks (Figs. 8–9); the bulk-rock Th/Yb and 562 La/Lu ratios are high relative to residual mantle rocks (Fig. 10); and the PGE compositions exhibit relatively low Ir abundances and Pt/Ir ratios (Figs. 11–12). 563

564 Another possibility is that the studied Outer Hebridean ultramafic-mafic rocks represent direct 565 equivalents of the large group of distinctly layered Archean ultramafic-mafic complexes exposed in the mainland LGC (see Section 2.1.1 for a full description; Fig. 2; Sills et al., 1982; Guice et al., 2018a, 566 567 2020). The analyzed samples show some overlap with the field for Archean layered complexes on 568 major element bivariate plots, but exhibit relative enrichment in SiO<sub>2</sub> and Cr<sub>2</sub>O<sub>3</sub>, and relative depletion 569 in  $Al_2O_3$  and CaO (Fig. 7). There are also some similarities in the trace element bulk-rock geochemistry, 570 with samples showing significant overlap with the range of normalized abundances with this field. 571 However, the normalized patterns are distinctive from these Archean layered complexes on both the 572 REE and trace element plots (Fig. 9). Whereas the layered complexes from the mainland LGC exhibit distinctly flat normalized REE and trace element patterns (Fig. 9; Guice et al. 2018b), the Outer 573 574 Hebridean ultramafic rocks from all localities display negatively sloping LREE (Fig 9a-d) and consistent 575 negative HFSE anomalies (Fig. 9e-h). This chemical distinction is further illustrated by the Yb versus 576 Ce/Sm, Yb versus La/Lu and Nb/Yb versus Th/Yb plots (Fig. 10).

577 Alternatively, the assessed ultramafic-mafic rocks could be correlatives of the generally massive, 578 peridotitic (Archean) complexes in the mainland LGC (see: Guice et al., 2020; Section 2.1.1). On major 579 element bivariate plots, the analyzed rocks are distinct from the small suite of samples for generally 580 massive, peridotitic complexes, displaying relative depletion in SiO<sub>2</sub>, MgO and Ni, and relative 581 enrichment in TiO<sub>2</sub>, Fe<sub>2</sub>O<sub>3</sub>, CaO, Na<sub>2</sub>O and Cr<sub>2</sub>O<sub>3</sub>. There are some similarities in the normalized REE and 582 trace element patterns shown by the Maaruig and Loch Mhorsgail samples (Fig. 9), with negatively sloping LREE patterns, negative HFSE anomalies and partial overlap with the field for generally 583 584 massive, peridotitic complexes. However, these samples also show some differences, including 585 relative enrichments in the HREE, some HFSE (e.g., Nb and Ta) and most incompatible elements (e.g., 586 Rb, Th). Moreover, the Coltraiseal Mor and Beinn a' Chuailean samples show little or no overlap with 587 this field on normalized REE and trace element plots (Fig. 9c-d, g-h). Samples also show limited 588 overlap with this group of Archean ultramafic-mafic complexes on most trace element bivariate plots 589 (Fig. 8), and on the Nb/Yb versus Th/Yb plot (Fig. 10c).

Finally, the studied ultramafic-mafic rocks in Lewis and Harris could be direct equivalents of the 590 591 Paleoproterozoic (ca. 2.4 Ga) Scourie Dykes exposed in the mainland LGC (see Section 2.1.2), as 592 proposed by several previous authors (e.g., Myers and Lisle, 1971; Davies et al., 1975). The most MgO-593 poor samples analyzed as part of this study - from the Coltraiseal Mor and Beinn a' Chuailean 594 complexes — share some geochemical characteristics with the most magnesian mainland Scourie 595 Dykes (classified as picrites). This geochemical similarity can be seen in terms of: major element 596 compositions, with the exception of Ni (Fig. 7); chondrite-normalized REE patterns and normalized REE 597 abundances (Fig. 9c–d); primitive mantle-normalized trace element patterns, which includes negative 598 HFSE anomalies (Fig. 9g–h); and mildly fractionated ([Pd/Ir]<sub>N</sub> = 1.2–2.8) PGE patterns (Fig. 11c–d; Fig. 599 12). However, while the patterns are parallel to the field for MgO-rich mainland Scourie Dykes, the 600 Coltraiseal Mor and Beinn a' Chuailean complexes show a small depletion (relative to the MgO-rich 601 mainland Scourie Dykes) in almost all elements on normalized REE and trace element plots (Fig. 9).

In contrast, the samples from Maaruig and Loch Mhorsgail are geochemically distinct from the mainland Scourie Dykes. They are considerably more magnesian (> 30 wt. % MgO) than the most MgOrich Scourie Dykes (< 24 wt. % MgO) and show differences in the abundance of most other major elements (Fig. 7). Moreover, samples from these two localities exhibit significant depletion in all trace elements relative to the Scourie Dyke picrites, as illustrated on the trace element bivariate plots (Figs. 8, 10), chondrite-normalized REE plot (Fig. 9a–b) and primitive mantle-normalized trace element plots (Fig. 9e–f).

## 609 6.0 DISCUSSION

### 610 6.1 Mapping, field observations and relative age constraints

611 Myers and Lisle (1971) described the ultramafic-mafic bodies in Lewis and Harris as small (generally < 612 0.5 km<sup>2</sup>) lenses and remnants that can be broadly divided into the following two groups based on 613 lithological characteristics: (1) mafic rocks - comprising < 0.5 cm diameter clinopyroxene and 614 hornblende "clots", alongside a plagioclase-dominated groundmass — that show relatively 615 homogenous textures and no evidence for layering or chilled margins; and (2) coarse-grained, layered ultramafic-mafic rocks, comprising olivine, orthopyroxene, clinopyroxene, plagioclase and 616 617 hornblende in variable proportions, alongside minor chromite and phlogopite. Other research 618 conducted by Mason and Brewer (2004) describes a suite of mafic dykes concentrated in Harris that 619 comprise hornblende, plagioclase and quartz, with these occurrences reportedly cross-cutting the TTG 620 gneiss. Most of these ultramafic-mafic rocks in Lewis and Harris are considered younger than the TTG 621 (e.g., Myers and Lisle, 1971), but selected occurrences have been suggested to pre-date the TTG gneiss 622 based on their chaotic distribution within the TTG gneiss (e.g., Mason and Brewer 2004). Fettes and 623 Mendum (1987) describe "Younger Basics" and "Older Basics", which are interpreted as correlatives 624 of the mainland Scourie Dykes and layered bodies that pre-date the TTG protoliths respectively. In this 625 section, we place the Maaruig, Loch Mhorsgail, Coltraiseal Mor and Beinn a' Chuailean bodies within

the context of these previous studies, and consider the relative age relations with the surroundinglithologies.

628 6.1.1 Maaruig and Loch Mhorsgail

629 The metaperidotite and metapyroxenite samples from Maaruig and Loch Mhorsgail have a mineralogy 630 (Table 1; Section 5.1) comparable to the Group 2 occurrences described by Myers and Lisle (1971; see 631 above). This correlation is supported by other aspects of the field characteristics, such as the 632 prominent brown weathered surfaces that stand proud of the surrounding TTG gneiss, and presence 633 of layering on mm-, cm-, dcm-, and m-scales (Section 3; Figs. 3 and 4). These group 2 ultramafic-mafic 634 bodies have previously been considered to represent deformed Paleoproterozoic dykes that are 635 possibly correlatives of the mainland Scourie Dykes (Fig. 2; Myers and Lisle 1971), with this broad 636 hypothesis potentially supported by a ca. 2.1 Ga Sm-Nd (bulk-rock) isochron age yielded from a mafic 637 rock collected from the Maaruig area (Cliff et al. 1998). However, the sample location reported does 638 not correlate with the area mapped here. Rather, our field mapping and observations suggest that the 639 Maaruig and Loch Mhorsgail bodies could be older than or broadly coeval with the local TTG gneiss. 640 This interpretation is supported by the map-scale discordance between the ultramafic layering and 641 lithological contacts at both localities (Figs. 3 and 4); and by the presence of meter-scale mafic pods 642 in the TTG immediately adjacent to the ultramafic–mafic bodies at Loch Mhorsgail (Fig. 4), which could 643 reflect intrusion by the TTG protoliths or sagduction of ultramafic-mafic material into partially molten 644 TTG (see Johnson et al. 2016 and references therein).

Although these observations are not irrefutable evidence of a pre-TTG origin for Maaruig and Loch Mhorsgail, an important comparison with the Archean layered bodies of the LGC's mainland can be made, with these occurrences likely post-dating the local TTG gneiss protoliths (Burton et al., 2000; Guice et al., 2018a). This group of mainland ultramafic–mafic complexes exhibit consistent concordance between layering, lithological contacts and the TTG foliation, despite being considerably more deformed that the Maaruig and Loch Mhorsgail bodies studied here (Guice et al., 2020).

Similarly, there is no spatial relationship between the mainland ultramafic–mafic bodies and meterscale mafic pods in the surrounding TTG, which is a notable feature of the Loch Mhorsgail occurrence.
A pre-TTG hypothesis is therefore considered to be more likely than an interpretation whereby these
occurrences represent deformed Paleoproterozoic dykes.

655 6.1.2 Coltraiseal Mor and Beinn a' Chuailean

656 The metagabbronorite and meta-olivine gabbronorite samples from Coltraiseal Mor and Beinn a' 657 Chuailean also contain olivine, orthopyroxene, clinopyroxene amphibole and plagioclase, alongside 658 minor oxide minerals and phlogopite, suggesting that they may also correlate with the Group 2 659 occurrences of Myers and Lisle (1971). However, there are some differences in the field characteristics 660 shown by the Coltraiseal Mor and Beinn a' Chuailean bodies. This includes: relatively homogenous 661 modal mineral proportions between samples (Table 1); presence of plagioclase and phlogopite as 662 major mineral phases (Fig. 6; Table 1); absence of distinctive mineralogical layering on any scale; and 663 consistent parallelism between TTG foliation and lithological boundaries. This raises the possibility 664 that the Coltraiseal Mor and Beinn a' Chuailean bodies represent a different age relationship with the 665 TTG gneiss (and thus record a distinct petrogenesis) to that favoured for Maaruig and Loch Mhorsgail 666 (Section 6.1.1).

# 667 6.2 Metamorphism and element mobility

Irrespective of the age relations with the TTG gneiss, the studied ultramafic–mafic bodies have all been subject to at least one period of metamorphism: the 1.9–1.6 Ga greenschist–amphibolite-facies Laxfordian tectonothermal event (Fig. 2). This event resulted in local migmatization of the TTG gneiss and the intrusion of associated granites and pegmatites (Dearnley, 1962; Davies et al., 1975; Fettes and Mendum, 1987; Shaw et al., 2016), with such effects most pervasive in the northern and western parts of Lewis (Fig. 1).

674 In the studied thin sections, metamorphic re-crystallization is evidenced by 120° triple junctions shown
675 by 0.5–2.0 mm diameter amphibole grains from all localities (Fig. 6). These rocks show limited

petrographic evidence for alteration, with olivine extremely fresh (Fig. 6a–d) and clinopyroxene zoning sometimes preserved (Fig. 6e, g–h). Some samples show slightly more petrographic evidence of alteration (e.g., Lw16\_884 from Coltraiseal Mor), which manifests as amphibolitization of clinopyroxene and sericitization of plagioclase (Fig. 6f). However, fresh olivine, pyroxene and plagioclase are all preserved even in the most visibly altered samples.

681 This petrographic evidence, which suggests that the samples studied here have been subject to 682 relatively limited hydrothermal alteration, is supported by the bulk-rock trace element data. Within 683 suites of co-genetic samples, the relative mobility of trace elements can be tested by plotting individual elements against those considered to be most immobile (e.g., Zr, Y and Yb) and calculating 684 685 the R<sup>2</sup> value (Fig. 13; e.g., Cann, 1970; Guice, 2019). Given the possibility that the Maaruig and Loch 686 Mhorsgail bodies were derived from a phase of magmatism distinct from Coltraiseal Mor and Beinn a' 687 Chuailean (see Section 6.1), R<sup>2</sup> values are given (and element mobility tested) for these groups 688 separately (Fig. 13). We here use the samples from Maaruig and Loch Mhorsgail to assess element 689 mobility, as they comprise 10 of the 15 samples assessed as part of this study and are therefore more 690 statistically robust.

691 When plotted against Zr on bivariate plots (Fig. 13), a selection of elements, including Yb, Y, Eu and 692 Hf, show high  $R^2$  values ( $R^2 \ge 0.7$ ) for the Maaruig and Loch Mhorsgail samples. This suggests that these 693 elements have experienced limited bulk-rock element mobility due to metamorphism and 694 hydrothermal alteration. A second group of elements — including  $TiO_2$ , La, Ce, Nb, Ta and Th — show 695 moderate correlations ( $R^2 = 0.4-0.7$ ) with Zr that likely reflect small amounts of element mobility. The 696 interpretation of these elements as having experienced limited element mobility during 697 metamorphism is supported by the lack of correlation between trace element composition and 698 amphibole modal abundance, which is a phase derived from the alteration of clinopyroxene (see 699 Section 5.1). Samples LW16\_873 and LW16\_889 contain 45 modal % and 15 modal % amphibole

respectively, but exhibit near-identical normalized trace-element patterns for the elementsconsidered immobile or as having experienced limited mobility (Fig. 9).

A final group of elements — Rb (R<sup>2</sup> = 0.11), Ba (R<sup>2</sup>=0.0) and Cu (R<sup>2</sup> = 0.01) — display poor correlations with Zr (Fig. 13). Given their poor correlation with Zr, these elements likely experienced significant element mobility, with abundances in the studied rocks not reflective of primary magmatic compositions. As such, genetic interpretations are not based on these elements. Taken together, the studied ultramafic–mafic samples have experienced relatively limited bulk-rock element mobility as a consequence of metamorphism and associated hydrothermal alteration.

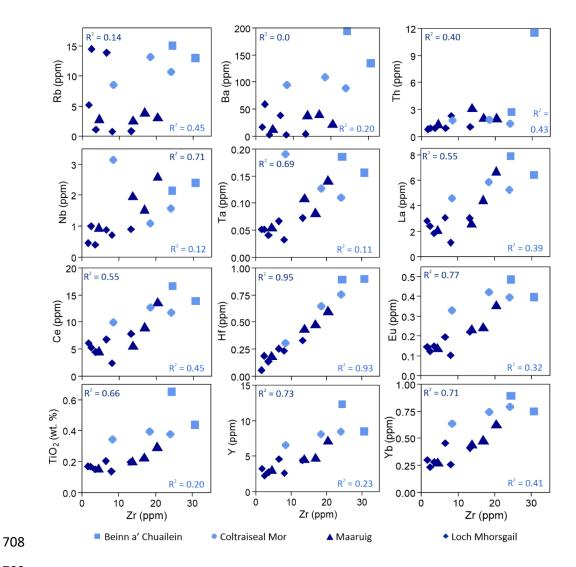


Fig. 13: Bivariate plots detailing the correlation between Zr and various trace elements. Separate R<sup>2</sup> values are provided for
 Maaruig and Loch Mhorsgail (dark blue), and for Coltraiseal Mor and Beinn a' Chuailean (light blue).

## 711 6.3 Petrogenesis of the studied ultramafic–mafic bodies

Ultramafic rocks can be produced in a variety of geological and tectonic environments, with several of these hypotheses proposed for ultramafic–mafic rocks exposed in the mainland LGC. This includes, but is not limited to: the lower portions of ophiolites/ oceanic lithosphere, including the mantle portion (Park and Tarney, 1987; Guice et al., 2020); komatiites that once formed part of a greenstone belt and were sagducted into the TTG (Johnson et al., 2016); cumulates, whose parental magmas could potentially be derived from several tectonic environments (Bowes et al., 1964; Guice et al., 2018a); or extension-related dykes (Hughes et al., 2014 and references therein).

In this section, we discuss the origin of the Maaruig, Loch Mhorsgail, Coltraiseal Mor and Beinn a' Chuailean bodies, and consider potential correlations with ultramafic–mafic rocks exposed in the mainland LGC's Central Region (see Section 2.1 for descriptions of these rocks). A comparison between the data presented here and various global/regional-scale datasets is provided in Section 5.3. Based on the chemical distinction between all analyzed ultramafic–mafic rocks studied here and residual mantle rocks, we consider it improbable that any of the analyzed samples are fragments of ophiolitic mantle. This hypothesis is therefore not considered in the succeeding sections.

## 726 6.3.1 Maaruig and Loch Mhorsgail

727 As discussed in Section 6.1, we consider it most likely that the Maaruig and Loch Mhorsgail bodies are 728 older than or coeval with the local TTG gneiss. This Archean-age interpretation contradicts the broad 729 hypothesis that these rocks represent deformed Paleoproterozoic dykes and, by extension, questions 730 any direct correlation with the mainland Scourie Dykes (Dearnley, 1962; Myers and Lisle, 1971; Davies 731 et al., 1975; Fettes and Mendum, 1987; Cliff and Rex, 1989). Moreover, other field and geochemical evidence contradict a direct equivalence between the Scourie Dykes and the Maaruig/Loch Mhorsgail 732 733 bodies. While subtle layering is present in some Scourie Dykes, the scale and prominence of the 734 layering presented in the Maaruig and Loch Mhorsgail bodies (Section 3.1–3.2) is not observed in the 735 Scourie Dykes. The Maaruig and Loch Mhorsgail samples are also extremely MgO-rich (> 30 wt. %

MgO). For comparison, most previously analyzed Scourie Dykes generally contain < 10 wt. % MgO,</li>
with a small group of picrites containing 15–25 wt. % MgO (Fig. 7).

738 Instead, both Maaruig and Loch Mhorsgail exhibit several features characteristics of cumulates, with 739 evidence for in-situ fractionation demonstrated by the distinctive modal layering observed on mm-, 740 cm-, dcm- and m-scales. In-situ fractionation is also evidenced by the chemical data, with most major 741 elements correlated with MgO (see Fig. 7), alongside fractionated PGE patterns (Fig. 11a-b). Given 742 this interpretation, it is unlikely that these ultramafic bodies can be correlated with the "generally 743 massive, peridotitic" (Archean) complexes exposed in the mainland LGC (see Section 2.1), with this 744 distinction supported by the chemical data (see Section 5.3). It is, however, potentially suggestive of 745 a correlation with the Archean "layered" complexes from the mainland LGC (see Fig. 2). Like this group 746 of Archean ultramafic-mafic rocks, the Maaruig and Loch Mhorsgail occurrences display distinctive 747 mineralogical layering on a variety of scales (Sills et al., 1982; Guice et al., 2018a). There are also some 748 chemical similarities, with significant overlap with the field for Archean layered complexes on 749 normalized REE and trace element plots (Fig. 9).

750 Despite this overlap, the flat patterns shown by the "layered" mainland ultramafic-mafic complexes 751 are distinct from the patterns shown by the Maaruig and Loch Mhorsgail samples, which exhibit 752 distinctive negative HFSE anomalies and LREE enrichment. Moreover, other aspects of the field 753 relationships are distinct from this group. Rather than forming relatively thin (on a scale of tens of 754 metres) units that can be traced for several hundred meters along strike (Guice et al., 2018a), the 755 Maaruig and Loch Mhorsgail rocks occur as elliptical-shaped pods that exhibit discordance between 756 layering and lithological contacts (see Section 6.1). As such, we consider it unlikely that the studied 757 Outer Hebridean ultramafic-mafic bodies are direct equivalents of the layered complexes exposed in 758 the mainland LGC, and Maaruig and Loch Mhorsgail may thus represent a distinct type of ultramafic-759 mafic magmatism in the LGC that is currently recognized only in the Outer Hebridean islands west of 760 the OHFZ.

761 An alternative hypothesis is that the Maaruig and Loch Mhorsgail bodies represent cumulates that are 762 genetically related to the Scourie Dykes. However, as well as being unlikely based on the favoured age 763 relationships (Section 6.1), this interpretation is inconsistent with normalized trace element patterns 764 shown by the Maaruig and Loch Mhorsgail samples. These samples exhibit negative HFSE anomalies 765 and are parallel with those of the Scourie Dykes, but are depleted in all trace elements relative to this 766 field (see Fig. 9). If they were cumulate parents of the melts that formed the Scourie Dykes, 767 complimentary geochemical signatures would be expected, rather than the parallel patterns observed 768 (Charlier et al., 2005; Ma et al., 2016; Schaen et al., 2017). For example, ultramafic cumulates from 769 the Nincheng complex (North China Craton) are highly depleted in Sr and LREE, with the derivative 770 melts (preserved as adakites) exhibiting relatively high Sr/Y and La/Yb ratios (Ma et al., 2016).

771 The distinctive negative HFSE anomalies — alongside the associated LREE enrichment shown by all of 772 the analyzed samples from Maaruig and Loch Mhorsgail (as well as Coltraiseal Mor and Beinn a' 773 Chuailean) — are a bulk-rock geochemical signature that could reflect one or more of the following 774 potential origins: (a) parental magmas derived from subduction-related processes (Klemme et al., 775 2005); (b) crustal contamination during magma ascent (Arndt, 1999); (c) secondary processes, such as 776 interaction with hydrothermal fluids (Lahaye et al., 1995); (d) cumulate effects, whereby LREE-rich 777 minerals are concentrated in these specific layers/units whilst the HFSE have been retained in the 778 residual magma; and (e) parental magmas partially derived from a previously metasomatized sub-779 continental lithospheric mantle (Hughes et al., 2014). While it is not possible to assess these 780 hypotheses robustly using the data presented here, several comments can be made. First, as the 781 Maaruig and Loch Mhorsgail rocks are considered to have experienced limited element mobility (see 782 Section 6.2), hypothesis (c) is considered unlikely, but is not completely ruled out given the small 783 sample set and potentially cryptic effects of hydrothermal alteration in Archean cratons (Guice et al., 784 2018b). Second, no distinctly LREE-rich mineral phases are identified in the Maaruig and Loch 785 Mhorsgail samples. Given the evidence for limited hydrothermal alteration, which is a process capable 786 of generating LREE enrichment (Rollinson and Gravestock, 2012; Guice et al., 2018b), hypothesis (d) is also considered improbable, but not ruled out. It is therefore likely that the distinctive geochemical
signature is derived from the parental magma, but the specific process(es) responsible remains an
open question.

#### 790 6.3.2 Coltraiseal Mor and Beinn a' Chuailean

791 One hypothesis is that these two ultramafic-mafic bodies are genetically related to the ultramafic 792 rocks at Maaruig and Loch Mhorsgail, with all occurrences representing variably fractionated products 793 of the same parental magma. Despite the aforementioned differences in field characteristics (see 794 above; Section 6.1), this hypothesis is potentially supported by some of the petrographic and chemical 795 characteristics. The mineral assemblage is broadly comparable to Maaruig and Loch Mhorsgail, with 796 the main differences being the prevalence of clinopyroxene, plagioclase and phlogopite in the 797 Coltraiseal Mor and Beinn a' Chuailean samples, which could potentially be attributed to magmatic 798 differentiation. Moreover, the chondrite-normalized REE and primitive mantle-normalized patterns 799 shown by all four localities studied here are parallel to one another.

800 Alternatively, there are several geochemical similarities between the Coltraiseal Mor and Beinn a' 801 Chuailean samples and the mainland Scourie Dykes (Section 5.3), raising the alternate possibility that 802 these occurrences are Outer Hebridean equivalents of this well-documented suite of ca. 2.4 Ga dykes 803 exposed in the mainland LGC (Fig. 2; Section 2.1.2). This hypothesis is potentially supported by the 804 favoured age relationship with the TTG gneiss (see Section 6.1), and by several field characteristics. 805 Unlike Maaruig and Loch Mhorsgail, Coltraiseal Mor and Beinn a' Chuailean show relatively consistent 806 modal mineral proportions between samples, alongside an absence of modal mineralogical layering. 807 On balance, we consider this latter hypothesis more likely, whereby the Coltraiseal Mor and Beinn a' 808 Chuailean are Paleoproterozoic dyke fragments that could be direct equivalents of the Scourie Dykes 809 exposed on the mainland.

#### 810 6.4 Implications for the Lewisian Gneiss Complex, North Atlantic Craton

811 This study identifies a new phase of Archean ultramafic-mafic magmatism in the LGC: a suite of 812 Archean cumulates in the Outer Hebrides of Lewis and Harris, as represented by the Maaruig and Loch Mhorsgail bodies. In terms of their field, petrographic and geochemical characteristics, these 813 814 occurrences are distinct from any of the Archean ultramafic-mafic magmatism currently described in 815 the mainland LGC's well-studied Central Region (see Section 2.1). This raises the possibility that Lewis 816 and Harris (west of the OHFZ) formed a distinct crustal block that was separate from the mainland 817 LGC's Central Region during the Mesoarchean, although the implications of this finding are open to 818 interpretation. These two (or more) crustal blocks could have been separate terranes during the 819 Mesoarchean, with their unique magmatic evolutions during this Era reflective of their origin as 820 separate (micro)continents (e.g., Mason and Brewer, 2004; Kinny et al., 2005; Love et al., 2010). 821 Alternatively, it is possible that the distinctive Mesoarchean evolution reflects heterogeneity within a 822 once continuous piece of Archean crust.

823 In either case, the interpretation of the Coltraiseal Mor and Beinn a' Chuailean bodies as deformed 824 Paleoproterozoic dykes that could be correlatives of the mainland LGC Scourie Dykes — as is 825 considered most likely (see Section 6.3.2) — suggests that the Outer Hebrides (west of the OHFZ) and 826 mainland portions of the LGC were proximal to one another by ca. 2.4 Ga. This hypothesis is consistent 827 with recent U-Pb zircon geochronology conducted by Davies and Heaman (2014), who assigned a 2.41 828 Ga crystallization age to the Cleitichean Beag Dyke, which is located in central Lewis and is considered to be an Outer Hebridean "Scourie Dyke" (Fig. 1b). When combined with the identification of a distinct 829 830 phase of Archean ultramafic-mafic magmatism in Lewis and Harris (represented by Maaruig and Loch 831 Mhorsgail), this finding suggests that a major tectonic juxtaposition — whether via. subductionaccretion or large-scale crustal faulting - likely occurred in the LGC in the Neoarchean or early 832 833 Paleoproterozoic prior to 2.42 Ga.

#### **6.5 Ultramafic–mafic rocks: a crucial component of the early Earth puzzle**

As described in the introduction to this paper, the Archean–Paleoproterozoic evolution of the LGC is described by competing models, including end-member models whereby it is interpreted to represent: (a) a section of broadly continuous Archean crust (Park and Tarney, 1987); or (b) multiple geologically unique terranes assembled via plate tectonic processes (Kinny et al., 2005 and references therein). This craton-scale debate reflects a broader discussion about the nature and evolution of Earth's geodynamic regime(s) during the Archean and Proterozoic Eons, which remains a topic of significant debate (e.g., Arndt, 2013; Kamber, 2015; Bédard, 2018).

842 In the last 10 years, several important contributions to this research topic have assessed the temporal 843 evolution of several geochemical and geological proxies, including the thermobarometric ratio 844 recorded by metamorphic rocks (e.g., Brown, 2008; Brown and Johnson, 2018; Holder et al., 2019; 845 Brown et al., 2020) and the bulk-rock composition of mafic and/or granitoid rocks (Dhuime et al., 2015; 846 Condie, 2018; Moyen and Laurent, 2018; Smithies et al., 2018; Johnson et al., 2019). These records highlight evidence for a significant evolution on Earth between 3.5 and 2.2 Ga, which is often 847 848 interpreted as reflecting the onset of plate tectonics (Cawood et al., 2018; Tang et al., 2018). Other 849 authors point out that direct geological evidence for plate tectonics — such as the presence of 850 ophiolites and blueschists — are almost exclusively concentrated in rocks younger than 1 Ga (Stern, 851 2008, 2020). Alternatively, zircon grains from Jack Hills record an emergence of peraluminous granitic 852 rocks at 3.6 Ga, which could be the product of widespread subduction and the onset of plate tectonics 853 (Ackerson et al., 2021).

By combining these important observations with more spatially focused projects aiming to constrain the petrogenesis of units within their geological context, it may be possible to establish with greater confidence the specific geodynamic processes that operated during the Archean and Proterozoic Eons, and how these processes evolved through time. Ultramafic–mafic rocks have the potential to provide particularly important insights due to their formation in a broad-range of geological environments. In

859 the LGC, these potential interpretations include: layered intrusions remnants (Bowes et al., 1964; 860 Guice et al., 2018a, 2020); accreted oceanic crust (Park and Tarney, 1987); fragments of Archean 861 mantle (Guice et al., 2020); sagducted remnants of one or more greenstone belt(s) (Johnson et al., 862 2016); and mafic dyke fragments (Mason and Brewer 2004). The historic limitation — when 863 attempting to constrain which of these hypothesis is most likely for individual, or suites of, Archean-864 Paleoproterozoic ultramafic-mafic bodies — is that the primary stratigraphy is disrupted by 865 deformation and the primary geochemistry affected by metamorphism (e.g., Guice et al., 2018a, 866 2018b).

In this study, we have combined detailed field observations with widely available petrographic and 867 868 geochemical techniques to demonstrate that four apparently similar ultramafic-mafic bodies in the 869 Lewisian Gneiss Complex of the Outer Hebrides likely represent multiple magmatic events. We have 870 also deciphered broad geological environments for their formation and considered how they relate, 871 petrogenetically and temporally, to other ultramafic-mafic rocks in the LGC and broader NAC (Section 872 6.4). This adds to a number of recent papers — focusing on ultramafic-mafic rocks — that have 873 successfully utilized similar approaches to extract crucial information about the evolution of various 874 Archean cratons (Szilas et al., 2014, 2015; Anhaeusser, 2015; Grosch and Slama, 2017; Guice et al., 875 2018a, 2018b, 2019; Pinheiro et al., 2021). Such first-order geological constraints are vitally important 876 if we are to successfully apply modern, high-precision isotopic constraints (e.g., Sm-Nd; Re-Os) to 877 ultramafic-mafic bodies and, ultimately, utilize their potential to provide crucial insights into the 878 geodynamic processes responsible for the creation and destruction of Earth's lithosphere during the 879 Archean and Proterozoic Eons.

## 880 7.0 CONCLUSIONS

1. This study identifies a previously unrecognized phase of ultramafic–mafic magmatism in the LGC: a
suite of Archean cumulates represented by the Maaruig and Loch Mhorsgail bodies in the Outer
Hebrides of Lewis and Harris. These occurrences are likely older than, or broadly coeval with, the

protoliths to the TTG gneiss that comprise the majority of the LGC (> 2.8 Ga). They are also geochemically distinct from anything currently identified in the mainland LGC's Central Region, potentially suggesting that the Outer Hebrides of Lewis and Harris (west of the OHFZ) was a distinct crustal block to that of the mainland LGC's Central Region in the late Mesoarchean.

2. A second group of ultramafic-mafic bodies — represented by the Coltraiseal Mor and Beinn a'
Chuailean bodies — are likely dismembered Paleoproterozoic dykes that could be correlatives of the
mainland Scourie dykes (extension-related, ca. 2.4 Ga ultramafic-mafic dykes). This supports recent
U-Pb zircon geochronology (Davies and Heaman 2014), which assigned a 2.41 Ga crystallization age to
a proposed Scourie Dykes in the Outer Hebrides (the Cleitichean Beag Dyke). It also suggests that the
Outer Hebridean and mainland portions of the LGC were proximal to one another by the early
Paleoproterozoic, placing an important constraint on the tectonic evolution of the LGC.

#### 895 ACKNOWLEDGEMENTS

GLG would like to thank Tony Oldroyd for producing a suite of high quality polished thin sections and Ellis Krishan, who crushed and ground the samples to fine powders. GLG also thanks the Society of Economic Geologists (Graduate Fellowship Award) for providing a generous bursary in 2016 (when the lead author was a graduate student), which enabled some of the fieldwork conducted as part of this study. SRM thanks Christ's College for providing funding in 2019 to support fieldwork, Ben Akrill for assistance during fieldwork, Catriona Morrison and family for their hospitality during fieldwork at Maaruig, and the Mhorsgail Estate for providing assistance with land access at Mhorsgail.

## **TABLES**

**Table 1:** Modal mineralogy for each sample assessed as part of this study. Abbreviations: Col. Mor =

905 Coltraiseal Mor; BaC = Beinn a' Chuailean; ol = olivine; opx = orthopyroxene; cpx = clinopyroxene;

amph = amphibole; ox = oxide phases; plag = plagioclase; phlo = phlogopite; Acc. = accessory phase.

Locality	Sample	Grid ref (NB)	ol	орх	срх	amph	ох	plag	phlo	Rock name
Maaruig	Lw16_827	20398/06292	60	6	2.5	30	1.5			Metaperidotite
Maaruig	Lw16_828	20502/06187	40	22.5	1	35	1.5			Metapyroxenite
Maaruig	Lw16_903	20332/06278	79	11	1	7	2			Metaperidotite
Maaruig	Lw16_905	20023/06159	35	17	2	45	1			Metapyroxenite
Mhorsgail	Lw16_863	13415/22692	27	22	3	46	2			Metapyroxenite
Mhorsgail	Lw16_869	13409/22624	34	40		25	1		Acc.	Metapyroxenite
Mhorsgail	Lw16_871a	13516/22167	35	15		47	2.5		0.5	Metapyroxenite
Mhorsgail	Lw16_871b	13516/22167	68			30	2	Acc.	Acc.	Metaperidotite
Mhorsgail	Lw16_871c	13516/22167	50	5		43	2			Metaperidotite
Mhorsgail	Lw16_872	13726/21610	34	22		43	1		Acc.	Metapyroxenite
Col. Mor	Lw16_873	16498/22005	5	38	4	45	Acc.	6	2	Metagabbronorite
Col. Mor	Lw16_883	16546/22050	4	39	10	31	Acc	15	1	Metagabbronorite
Col. Mor	Lw16_884	16570/22091	5	38	12	30	1	12.5	1.5	Metagabbronorite
BaC	Lw16_899	19791/24719	15	40	20	15		8	2	Meta-ol gabbronorite
BaC	Lw16_900	19741/24717	3	25	25	19		8	20	Metagabbronorite

**<u>Table 2</u>**: Major and trace element analyses for each of the samples analyzed as part of this study.

1 Pa.	I			I						1
Locality	007	828	aruig	005	062	969	Loch Mł 871A	-	0710	070
Sample (Lw16_)	827	828	903	905	863	869	871A	871B	871C	872
Major elements (wt.	•	40 77	42.05	42.24	44.22	46.44	40.44	44.40	40 55	46 57
SiO <sub>2</sub>	42.76	43.77	42.95	42.34	44.33	46.41	40.14	44.10	43.55	46.57
TiO <sub>2</sub>	0.19	0.22	0.15	0.29	0.14	0.15	0.17	0.20	0.17	0.20
Al <sub>2</sub> O <sub>3</sub>	4.35	3.79	2.31	4.91	1.99	2.39	2.54	3.38	2.84	3.40
Fe <sub>2</sub> O <sub>3</sub>	13.79	13.45	12.33	13.65	13.63	13.06	13.15	11.79	12.48	12.11
MnO	0.18	0.18	0.17	0.18	0.20	0.20	0.18	0.16	0.17	0.18
MgO	33.60	33.92	38.68	32.69	34.37	33.85	39.58	34.74	36.59	32.01
CaO	3.39	2.86	1.78	3.98	4.06	2.69	2.49	3.67	2.35	3.70
Na <sub>2</sub> O	0.61	0.64	0.32	0.78	0.32	0.31	0.32	0.51	0.34	0.63
K <sub>2</sub> O	0.16	0.19	0.12	0.22	0.06	0.05	0.14	0.29	0.30	0.08
P <sub>2</sub> O <sub>5</sub>	0.02	0.03	0.02	0.05	0.01	0.01	0.03	0.02	0.02	0.02
LOI	2.46	2.03	4.76	1.71	2.10	1.13	3.77	1.69	2.56	1.14
trace elements (ppm	•									
V	93.1	83.5	62.6	104.1	95.4	88.7	76.4	90.1	80.3	96.8
Cr	6415	6362	7607	6461	5888	5536	8408	7437	7765	7404
Со	100.7	98.1	97.7	206.4	93.6	93.0	103.2	88.0	95.3	88.4
Ni	1927	1768	2092	1692	1570	1325	2141	1899	2005	1674
Cu	16.63	26.94	10.52	132.94	8.65	10.77	12.18	11.30	14.56	16.35
Zn	129.9	124.6	107.6	152.5	112.3	100.4	111.8	98.6	119.6	91.4
Ga	4.94	4.41	3.02	5.96	2.57	3.11	3.45	4.68	3.80	5.62
Rb	2.46	3.76	2.72	2.94	0.74	1.07	5.16	13.84	14.48	0.81
Sr	51.00	62.93	20.37	78.66	18.73	23.44	18.56	23.67	19.27	41.22
Y	4.46	4.61	2.94	7.04	2.57	2.74	3.21	4.57	2.26	4.38
Zr	13.74	16.91	4.56	20.45	8.08	3.61	1.71	6.56	2.46	13.24
Nb	1.94	1.51	0.92	2.57	0.71	0.40	0.45	0.88	1.00	0.90
Cs	n.d	0.07	0.04	0.03	n.d	0.03	0.15	0.40	0.30	n.d
Ва	37.17	39.03	11.22	20.70	2.46	2.05	16.58	37.96	59.12	4.00
La	2.51	4.38	2.00	6.61	1.10	1.83	2.79	3.05	2.40	3.02
Ce	5.43	8.84	4.42	13.50	2.35	4.48	6.06	6.76	5.31	7.81
Pr	0.69	0.98	0.53	1.54	0.28	0.54	0.72	0.77	0.53	0.91
Nd	3.10	4.08	2.24	6.35	1.40	2.24	2.89	3.26	1.93	3.72
Sm	0.74	0.84	0.50	1.36	0.39	0.49	0.59	0.75	0.38	0.86
Eu	0.23	0.24	0.13	0.35	0.10	0.15	0.14	0.19	0.12	0.22
Gd	0.67	0.78	0.44	1.20	0.41	0.40	0.48	0.69	0.37	0.72
Tb	0.13	0.14	0.08	0.21	0.07	0.07	0.09	0.12	0.06	0.12
Dy	0.74	0.77	0.47	1.20	0.47	0.43	0.54	0.71	0.38	0.74
Но	0.15	0.15	0.10	0.23	0.10	0.09	0.11	0.15	0.08	0.14
Er	0.41	0.44	0.25	0.65	0.26	0.27	0.29	0.43	0.21	0.40
Tm	0.07	0.06	0.04	0.10	0.04	0.05	0.05	0.06	0.03	0.06
Yb	0.43	0.47	0.27	0.62	0.26	0.28	0.30	0.45	0.23	0.41
Lu	0.06	0.07	0.04	0.10	0.05	0.04	0.05	0.08	0.03	0.07
Hf	0.43	0.47	0.18	0.59	0.23	0.13	0.06	0.25	0.19	0.33
Та	0.11	0.08	0.05	0.14	0.03	0.04	0.05	0.07	0.05	0.07
Pb	0.59	0.93	0.51	0.80	1.80	0.30	2.15	4.23	50.54	0.66
Th	3.06	1.98	1.29	1.95	2.28	0.91	0.82	0.94	0.92	1.09
U	0.09	0.17	0.10	0.31	0.05	0.08	0.12	0.12	0.09	0.11
Normalized trace ele										
[La/Lu] <sub>ch</sub> N	4.13	6.33	4.78	6.98	2.39	4.83	6.06	4.10	8.27	4.56
[La/Sm] <sub>ch</sub> N	2.11	3.27	2.49	3.04	1.74	2.33	2.98	2.54	3.90	2.20
[Nb/La] <sub>pm</sub> N	0.76	0.34	0.45	0.38	0.63	0.21	0.16	0.28	0.41	0.29
[Th/Yb] <sub>pm</sub> N	39.10	23.12	26.70	17.37	48.80	18.16	15.28	11.46	21.93	14.80
[Ta/Yb]pmN	2.94	2.02	2.38	2.69	1.49	1.73	2.06	1.75	2.63	2.11
	2.54	2.02	2.50	2.05	1.75	1.75	2.00	1.75	2.05	2.11

# 919 <u>Table 2 (cont.):</u>

	Ì		- 1		1	
Locality		Coltraiseal N		Beinn a' Chuailein		
Sample (Lw16_)	873	883	884	889	900	
Major elements (wt. %)						
SiO <sub>2</sub>	52.70	51.37	50.54	51.22	50.96	
TiO <sub>2</sub>	0.38	0.39	0.35	0.44	0.65	
Al <sub>2</sub> O <sub>3</sub>	5.78	6.56	5.72	6.26	7.62	
Fe <sub>2</sub> O <sub>3</sub>	10.20	11.76	12.29	11.91	12.76	
MnO	0.18	0.19	0.19	0.19	0.19	
MgO	20.29	21.94	23.55	21.85	18.96	
CaO	8.67	6.00	5.78	6.25	6.35	
Na <sub>2</sub> O	0.93	0.88	0.71	0.95	1.39	
K <sub>2</sub> O	0.31	0.41	0.32	0.44	0.67	
$P_2O_5$	0.02	0.04	0.03	0.05	0.08	
LOI	0.00	1.12	0.00	0.00	0.00	
trace elements (ppm)						
V	180.0	145.5	148.3	146.1	178.3	
Cr	3725	3172	3373	3089	2641	
Со	55.6	66.8	587.6	66.2	60.9	
Ni	709	862	1087	850	543	
Cu	28.83	26.79	648.88	39.91	41.48	
Zn	77.6	95.0	94.4	100.0	94.2	
Ga	9.04	7.57	7.49	8.99	9.47	
Rb	10.61	13.11	8.51	12.97	15.02	
Sr	78.52	104.23	84.72	91.12	91.03	
Y	8.40	8.07	6.54	8.49	12.27	
Zr	24.03	18.43	8.36	30.65	24.38	
Nb	1.56	1.09	3.13	2.40	2.14	
Cs	0.18	0.15	0.12	0.18	0.21	
Ва	88.00	108.76	94.35	134.67	194.10	
La	5.23	5.86	4.58	6.41	7.86	
Ce	11.73	12.68	9.96	13.87	16.65	
Pr	1.40	1.49	1.17	1.63	1.88	
Nd	5.87	5.89	4.93	6.61	7.88	
Sm	1.39	1.23	1.07	1.27	1.68	
Eu	0.39	0.42	0.33	0.40	0.49	
Gd	1.32	1.20	1.08	1.43	1.58	
Tb	0.23	0.22	0.19	0.22	0.27	
Dy	1.45	1.28	1.15	1.39	1.62	
Но	0.27	0.24	0.22	0.26	0.29	
Er	0.82	0.75	0.59	0.20	0.82	
Tm	0.82	0.11	0.10	0.73	0.32	
Yb	0.19	0.74	0.63	0.75	0.89	
Lu	0.11	0.14	0.09	0.75	0.13	
Hf	0.11	0.11	0.09	0.12	0.13	
Та	0.75	0.04	0.19	0.90	0.89	
Pb Th	2.01	2.31	1.39	4.04	3.63	
Th	1.44	1.89	1.79	11.49	2.74	
U Normalized trace elemen	0.19	0.23	0.17	0.24	0.30	
Normalized trace elemen		r 77	F F 2	F 7F	6 20	
[La/Lu] <sub>ch</sub> N	4.86	5.77	5.53	5.75	6.29	
[La/Sm] <sub>ch</sub> N	2.35	2.98	2.66	3.15	2.93	
[Nb/La] <sub>pm</sub> N	0.29	0.18	0.67	0.37	0.27	
[Th/Yb] <sub>pm</sub> N	10.13	14.16	15.66	85.42	17.02	
[Ta/Yb] <sub>pm</sub> N	1.66	2.03	3.58	2.49	2.48	

#### 921 **REFERENCES**

- Ackerson, M.R., Trail, D., and Buettner, J., 2021, Emergence of peraluminous crustal magmas and
   implications for the early Earth: Geochemical Perspective Letters, v. 17, p. 50–54.
- 924 Andersen, T., Whitehouse, M.J., and Burke, E.A.J., 1997, Fluid inclusions in Scourian granulites from
- 925 the Lewisian complex of NW Scotland: evidence for CO2-rich fluid in Late Archaean high-grade
- 926 metamorphism: Lithos, v. 40, p. 93–104.
- Anhaeusser, C.R., 2006, A reevaluation of Archean intracratonic terrane boundaries on the Kaapvaal
   Craton, South Africa: Collisional suture zones? Geological Society of America, Special Paper, v.
- 929 405, p. 193–210.
- 930 Anhaeusser, C.R., 2015, Metasomatized and hybrid rocks associated with a Palaeoarchaean layered
- 931 ultramafic intrusion on the Johannesburg Dome, South Africa: Journal of African Earth Sciences,

932 v. 102, p. 203–217, doi:10.1016/j.jafrearsci.2014.10.012.

- Arndt, N.T., 2013, Formation and Evolution of the Continental Crust: Geochemical Perspectives, v. 2,
  p. 405–533, doi:10.7185/geochempersp.2.3.
- Arndt, N., 1999, Why was flood volcanism on submerged continental platforms so common in the
  Precambrian? Precambrian Research, v. 97, p. 155–164.
- Baba, S., 1998, Proterozoic anticlockwise P–T path of the Lewisian Complex of South Harris, Outer
  Hebrides, NW Scotland: Journal of Metamorphic Geology, v. 16, p. 819–841.
- Baba, S., 1999, Sapphirine-bearing orthopyroxene-kyanite/sillimanite granulites from South Harris,
- 940 NW Scotland: evidence for Proterozoic UHT metamorphism in the Lewisian: Contributions to
- 941 Mineralogy and Petrology, v. 136, p. 33–47.
- 942 Barnicoat, A.C., 1983, Metamorphism of the Scourian Complex, NW Scotland: Journal of
- 943 Metamorphic Geology, v. 1, p. 163–182.

- 944 Barooah, B.C., and Bowes, D.R., 2009, Multi-episodic modification of high-grade terrane near Scourie
- 945 and its significance in elucidating the history of the Lewisian Complex: Scottish Journal of
- 946 Geology, v. 45, p. 19–41, doi:10.1144/0036-9276/01-384.
- Beach, A., 1974, Amphibolitization of Scourian granulites: Scottish Journal of Geology, v. 10, p. 35–
  43.
- Beach, A., 1973, The mineralogy of high temperature shear zones at Scourie, N.W. Scotland: Journal
  of Petrology, v. 14, p. 231–248.
- 951 Beach, A., Coward, M.P., and Graham, R.H., 1974, An interpretation of the structural evolution of the

952 Laxford Front, north-west Scotland: Scottish Journal of Geology, v. 9, p. 297–308.

- 953 Bédard, J.H., 2013, How many arcs can dance on the head of a plume? A "comment" on: A critical
- assessment of neoarchean "plume only" geodynamics: Evidence from the superior province, by
- 955 Derek Wyman, precambrian research, 2012: Precambrian Research, v. 229, p. 189–197,
- 956 doi:10.1016/j.precamres.2012.05.004.
- 957 Bédard, J.H., 2018, Stagnant lids and mantle overturns : Implications for Archaean tectonics ,
- 958 magmagenesis, crustal growth, mantle evolution, and the start of plate tectonics: Geoscience
- 959 Frontiers, v. 9, p. 19–49, doi:10.1016/j.gsf.2017.01.005.
- 960 Bowes, D.R., Park, R.G., and Wright, A.E., 1964, Layered intrusive rocks in the Lewisian of the North-
- 961 West Highlands of Scotland: Quarterly Journal of the Geological Society, v. 120, p. 153,
- 962 doi:10.1144/gsjgs.120.1.0153.
- Bowes, D.R., Wright, A.E., and Park, R.G., 1966, Origin of Ultrabasic and Basic Masses in Lewisian:
- 964 Geological Magazine, v. 103, p. 280-, doi:10.1017/S0016756800053449.
- 965 Brown, M., 2008, Characteristic thermal regimes of plate tectonics and their metamorphic imprint
- 966 throughout Earth history: When did Earth first adopt a plate tectonic mode of behavior? The
- 967 Geological Society of America, Special Paper, v. 440, p. 97–113.

- 968 Brown, M., and Johnson, T., 2018, Secular change in metamorphism and the onset of global plate
- 969 tectonics: American Mineralogist, v. 103, p. 181–196, doi:10.2138/am-2018-6166.
- 970 Brown, M., Johnson, T., and Gardiner, N.J., 2020, Plate Tectonics and the Archean Earth: Annual

971 Review of Earth and Planetary Sciences, v. 48, p. 291–320.

- 972 Burton, K.W., Capmas, F., Birck, J.L., Allegre, C.J., and Cohen, A.S., 2000, Resolving crystallisation ages
- 973 of Archean mafic-ultramafic rocks using the Re-Os isotope system: Earth and Planetary Science
  974 Letters, v. 179, p. 453–467.
- Cann, J.R., 1970, Rb, Sr, Y, Zr and Nb in some ocean floor basaltic rocks: Earth and Planetary Science
  Letters, v. 10, p. 7–11, doi:10.1016/0012-821X(70)90058-0.
- 977 Cartwright, I., Fitches, W.R., O'Hara, M.J., Barnicoat, A.C., and O'Hara, S., 1985, Archaean
- 978 supracrustal rocks from the Lewisian near Stoer, Sutherland: Scottish Journal of ..., v. 21, p.
- 979 187–196, doi:10.1144/sjg21020187.
- 980 Cawood, P.A., Hawkesworth, C.J., Pisarevsky, S.A., Dhuime, B., Capitanio, F.A., and Nebel, O., 2018,

981 Geological archive of the onset of plate tectonics: Phil. Trans. R. Soc. Lond., v. 376.

- 982 Charlier, B., Vander Auwera, J., and Duchesne, J.C., 2005, Geochemistry of cumulates from the
- 983 Bjerkreim-Sokndal layered intrusion (S. Norway): Lithos, v. 83, p. 255–276,
- 984 doi:10.1016/j.lithos.2005.03.005.
- 985 Cheadle, M.J., McGeary, S., Warner, M.R., and Matthews, D.H., 1987, Extensional structures on the
- 986 western UK continental shelf: a review of evidence from deep seismic profiling: Geological
- 987 Society, London, Special Publications, v. 28, p. 445–465.
- 988 Cliff, R.A., Gray, C.M., and Huhma, H., 1983, A Sm-Nd isotopic study of the South Harris Igneous
- 989 Complex, the Outer Hebrides: Contributions to Mineralogy and Petrology, v. 82, p. 91–98,
- 990 doi:10.1007/BF00371178.

- 991 Cliff, R.A., and Rex, D.C., 1989, Short Paper: Evidence for a 'Grenville' event in the Lewisian of the
- 992 northern Outer Hebrides: Journal of the Geological Society, v. 146, p. 921–924.
- 993 Cliff, R.A., Rex, D.C., and Guise, P.G., 1998, Geochronological studies of Proterozoic crustal evolution
- in the northern Outer Hebrides: Precambrian Research, v. 91, p. 401–418,
- 995 doi:http://dx.doi.org/10.1016/S0301-9268(98)00060-6.
- Condie, K.C., 2018, A planet in transition: The onset of plate tectonics on Earth between 3 and 2 Ga?
  Geoscience Frontiers, v. 9, p. 51–60, doi:10.1016/j.gsf.2016.09.001.
- 998 Corfu, F., 1998, U-Pb zircon systematics at Gruinard Bay, northwest Scotland : implications for the
- 999 early orogenic evolution of the Lewisian complex: Contributions to Mineralogy and Petrology,
- 1000 v. 133, p. 329–345.
- 1001 Corfu, F., Heaman, L.M., and Rogers, G., 1994, Polymetamorphic evolution of the Lewisian complex,
- 1002 NW Scotland, as recorded by U-Pb isotopic compositions of zircon, titanite and rutile:
- 1003 Contributions to Mineralogy and Petrology, v. 117, p. 215–228.
- 1004 Coward, M.P., Francis, P.W., Graham, R.H., Myers, J.S., and Watson, J., 1969, Remnants of an early
- 1005 metasedimentary assemblage in the Lewisian complex of the Outer Hebrides: Proceedings of
- 1006 the Geologists' Association, v. 80, p. 387–408.
- 1007 Crowley, Q.G., Key, R., and Noble, S.R., 2015, High-precision U–Pb dating of complex zircon from the
- Lewisian Gneiss Complex of Scotland using an incremental CA-ID-TIMS approach: Gondwana
   Research, v. 27, p. 1381–1391, doi:10.1016/j.gr.2014.04.001.
- 1010 Davies, F.B., 1974, A layered basic complex in the Lewisian, south of Loch Laxford, Sutherland:
- 1011 Journal of the Geological Society, v. 130, p. 279–284, doi:10.1144/gsjgs.130.3.0279.
- 1012 Davies, J.H.F.L., and Heaman, L.M., 2014, New U-Pb baddeleyite and zircon ages for the Scourie dyke
- 1013 swarm: A long-lived large igneous province with implications for the Paleoproterozoic evolution
- 1014 of NW Scotland: Precambrian Research, v. 249, p. 180–198,

- 1015 doi:10.1016/j.precamres.2014.05.007.
- 1016 Davies, F.B., Lisle, R.J., and Watson, J., 1975, The tectonic evolution of the Lewisian complex in
- 1017 northern Lewis, Outer Hebrides: Proceedings of the Geologists' Association, v. 86, p. 45–61.
- 1018 Dearnley, R., 1962, An Outline of the Lewisian Complex of the Outer Hebrides in Relation To That of
- 1019 the Scottish Mainland: Quarterly Journal of the Geological Society, v. 118, p. 143–176,
- 1020 doi:10.1144/gsjgs.118.1.0143.
- 1021 Dearnley, R., 1963, The Lewisian complex of South Harris With some observations on the
- 1022 metamorphosed basic intrusions of the Outer Hebrides , Scotland The paragneisses
- 1023 Paragneisses were first recognized and described from the Lewisian of South Harris: Quarterly
- 1024 Journal of the Geological Society, v. 119, p. 243–312.
- 1025 Dearnley, R., and Dunning, F., 1967, Metamorphosed and deformed pegmatites and basic dykes in
- the Lewisian complex of the Outer Hebrides and their geological significance: Quarterly Journal
  of the Geological Society, v. 123, p. 353–378.
- 1028 Debaille, V., Neill, C.O., Brandon, A.D., Haenecour, P., Yin, Q., Mattielli, N., and Treiman, A.H., 2013,
- 1029 Stagnant-lid tectonics in early Earth revealed by 142Nd in late Archean rocks: Earth and

1030 Planetary Science Letters, v. 373, p. 83–92, doi:10.1016/j.epsl.2013.04.016.

- 1031 Dhuime, B., Wuestefeld, A., and Hawkesworth, C.J., 2015, Emergence of modern continental crust
- about 3 billion years ago: Nature Geoscience, v. 8, p. 552–555, doi:10.1038/NGEO2466.
- Dilek, Y., and Polat, A., 2008, Suprasubduction zone ophiolites and Archean tectonics: Geology, v. 36,
  p. 431–432, doi:10.1016/0012.
- 1035 Evans, C.R., and Lambert, R.S.J., 1974, The Lewisian of Lochinver, Sutherland; the type area for the
- 1036 Inverian metamorphism: Journal of the Geological Society, v. 130, p. 125–150,
- 1037 doi:10.1144/gsjgs.130.2.0125.

1038	Faithfull, J.W., Dempster, T.J., MacDonald, J.M., and Reilly, M., 2018, Metasomatism and the
1039	crystallization of zircon megacrysts in Archaean peridotites from the Lewisian complex, NW

1040 Scotland: Contributions to Mineralogy and Petrology, v. 173, p. 99, doi:10.1007/s00410-018-

1041 1527-5.

1042 Feisel, Y., White, R.W., Palin, R.M., and Johnson, T.E., 2018, New constraints on granulite-facies

- 1043 metamorphism and melt pro- duction in the Lewisian Complex , northwest Scotland:
- Fettes, D.J., and Mendum, J.R., 1987, The evolution of the Lewisian complex in the Outer Hebrides:
  Geological Society Special Publications, v. 27, p. 27–44.

1046 Fettes, D.J., Mendum, J.R., Smith, D.I., and Watson, J. V, 1992, Geology of the Outer Hebrides.

1047 Memoir for 1: 100 000 (solid edition) geological sheets, Lewis and Harris, Uist and Barra1048 (Scotland):

1049 Fischer, S., Prave, A.R., Johnson, T.E., Cawood, P.A., Hawkesworth, C.J., and Horstwood, M.S.A.,

1050 2021, Using zircon in mafic migmatites to disentangle complex high-grade gneiss terrains-

1051 Terrane spotting in the Lewisian complex, NW Scotland: Precambrian Research, v. 355, p.1052 106074.

1053 Floyd, P.A., Winchester, J.A., and Park, R.G., 1989, Geochemistry and tectonic setting of Lewisian

clastic metasediments from the Early Proterozoic Loch Maree Group of Gairloch, NW Scotland:
Precambrian Research, v. 45, p. 203–214.

1056 Friend, C.R.L., and Kinny, P.D., 2001, A reappraisal of the Lewisian Gneiss Complex: geochronological

1057 evidence for its tectonic assembly from disparate terranes in the Proterozoic: Contributions to

1058 Mineralogy and Petrology, v. 142, p. 198–218, doi:10.1007/s004100100283.

- Furnes, H., de Wit, M., Staudigel, H., Rosing, M., and Muehlenbachs, K., 2007, A vestige of Earth's
  oldest ophiolite: Science, v. 315, p. 1704–1707, doi:10.1126/science.1139170.
- 1061 Godard, M., Jousselin, D., and Bodinier, J., 2000, Relationships between geochemistry and structure

- beneath a palaeo-spreading centre: a study of the mantle section in the Oman ophiolite: Earth
  and Planetary Science Letters, v. 180, p. 133–148.
- 1064 Godard, M., Lagabrielle, Y., Alard, O., and Harvey, J., 2008, Geochemistry of the highly depleted
- 1065 peridotites drilled at ODP Sites 1272 and 1274 (Fifteen-Twenty Fracture Zone, Mid-Atlantic
- 1066 Ridge): Implications for mantle dynamics beneath a slow spreading ridge: Earth and Planetary
- 1067 Science Letters, v. 267, p. 410–425, doi:10.1016/j.epsl.2007.11.058.
- Goodenough, K.M. et al., 2010, The Laxford Shear Zone: an end-Archaean terrane boundary?
   Geological Society, London, Special Publications, v. 335, p. 103–120, doi:10.1144/SP335.6.
- 1070 Goodenough, K.M., Crowley, Q.G., Krabbendam, M., and Parry, S.F., 2013, New u-pb age constraints
- 1071 for the Laxford Shear Zone, NW Scotland: Evidence fortectono-magmatic processes associated
- 1072 with the formation of a paleoproterozoic supercontinent: Precambrian Research, v. 232, p. 1–
- 1073 19, doi:10.1016/j.precamres.2013.05.006.
- 1074 Grosch, E.G., and Slama, J., 2017, Evidence for 3.3-billion-year-old oceanic crust in the Barberton
- 1075 greenstone belt, South Africa: Geology, v. 45, p. 1–4, doi:10.1130/G39035.1.
- 1076 Guice, G.L., 2019, Origin and geodynamic significance of ultramafic-mafic complexes in the North

1077 Atlantic and Kaapvaal Cratons: Cardiff University, http://orca.cf.ac.uk/123339/.

- 1078 Guice, G.L., McDonald, I., Hughes, H.S.R., and Anhaeusser, C.R., 2019, An evaluation of element
- 1079 mobility in the Modderfontein ultramafic complex, Johannesburg: Origin as an Archaean
- 1080 ophiolite fragment or greenstone belt remnant? Lithos, v. 332–333, p. 99–119,
- 1081 doi:10.1016/j.lithos.2019.02.013.
- 1082 Guice, G.L., McDonald, I., Hughes, H.S.R., MacDonald, J.M., Blenkinsop, T.G., Goodenough, K.M.,
- 1083 Faithfull, J.W., and Gooday, R.J., 2018a, Re-evaluating ambiguous age relationships in Archean
- 1084 cratons: Implications for the origin of ultramafic-mafic complexes in the Lewisian Gneiss
- 1085 Complex: Precambrian Research, v. 311, p. 136–156, doi:10.1016/j.precamres.2018.04.020.

- 1086 Guice, G.L., McDonald, I., Hughes, H.S.R., MacDonald, J.M., and Faithfull, J.W., 2020, Origin(s) and
- 1087 geodynamic significance of Archean ultramafic–mafic bodies in the mainland Lewisian Gneiss
- 1088 Complex, North Atlantic Craton: Journal of the Geological Society, v. 177, p. 700–717,
- 1089 doi:10.1144/jgs2020-013.
- 1090 Guice, G.L., McDonald, I., Hughes, H.S.R., Schlatter, D.M., Goodenough, K.M., Macdonald, J.M., and
- 1091 Faithfull, J.W., 2018b, Assessing the Validity of Negative High Field Strength-Element Anomalies
- as a Proxy for Archaean Subduction: Evidence from the Ben Strome Complex, NW Scotland:
- 1093 Geosciences, v. 8, p. 338, doi:10.3390/geosciences8090338.
- 1094 Hamilton, W.B., 2003, An alternative earth: GSA Today, v. 13, p. 4–12, doi:10.1130/1052-
- 1095 5173(2003)013<0004:AAE>2.0.CO;2.
- Heaman, L.M., and Tarney, J., 1989, U–Pb Baddeleyite ages for the Scourie Dyke Swarm, Scotland –
  evidence for 2 distinct intrusion events: Nature, v. 340, p. 705–708.
- 1098 Holder, R.M., Viete, D.R., Brown, M., and Johnson, T.E., 2019, Metamorphism and the evolution of

1099 plate tectonics: Nature, v. 572, p. 378–381, doi:10.1038/s41586-019-1462-2.

- Hollis, J.A., Harley, S.L., White, R.W., and Clarke, G.L., 2006, Preservation of evidence for prograde
- 1101 metamorphism in ultrahigh-temperature, high-pressure kyanite-bearing granulites, South
- Harris, Scotland: Journal of Metamorphic Geology, v. 24, p. 263–279, doi:10.1111/j.1525-
- 1103 1314.2006.00636.x.
- Huber, H., Koeberl, C., McDonald, I., and Reimold, W.U., 2001, Geochemistry and petrology of
- 1105 Witwatersrand and dwyka diamictites from south Africa: Search for an extraterrestrial
- 1106 component: Geochimica et Cosmochimica Acta, v. 65, p. 2007–2016, doi:10.1016/S0016-
- 1107 7037(01)00569-5.
- Hughes, H.S.R., McDonald, I., Goodenough, K.M., Ciborowski, T.J.R., Kerr, A.C., Davies, J.H.F.L., and
  Selby, D., 2014, Enriched lithospheric mantle keel below the Scottish margin of the North

- 1110 Atlantic Craton: Evidence from the Palaeoproterozoic Scourie Dyke Swarm and mantle
- 1111 xenoliths: Precambrian Research, v. 250, p. 97–126, doi:10.1016/j.precamres.2014.05.026.

1112 Imber, J., Holdsworth, R.E., Butler, C.A., and Lloyd, G.E., 1997, Fault-zone weakening processes along

- 1113 the reactivated Outer Hebrides Fault Zone: Journal of the Geological Society, v. 154, p. 105–
- 1114 109.
- 1115 Imber, J., Strachan, R.A., Holdsworth, R.E., and Butler, C.A., 2002, The initiations and early tectonic
  1116 significance of the Outer Hebrides Fault Zone, Scotland: Geological Magazine, v. 139, p. 609–
  1117 619, doi:10.1017/S0016756802006969.
- 1118 Jehu, T.J., and Craig, R.M., 1924, Geology of the Outer Hebrides. Part I.—The Barra Isles: Earth and

1119 Environmental Science Transactions of The Royal Society of Edinburgh, v. 53, p. 419–441.

- 1120 Jehu, T.J., and Craig, R.M., 1927, XX.—Geology of the Outer Hebrides. Part IV.—South Harris: Earth
- and Environmental Science Transactions of The Royal Society of Edinburgh, v. 55, p. 457–488.
- 1122 Jehu, T.J., and Craig, R.M., 1934, XXXIV.—Geology of the Outer Hebrides. Part V.—North Harris and
- 1123 Lewis: Earth and Environmental Science Transactions of The Royal Society of Edinburgh, v. 57,
- p. 839–874.
- 1125 Johnson, T.E., Brown, M., Goodenough, K.M., Clark, C., Kinny, P.D., and White, R.W., 2016,
- 1126 Subduction or sagduction ? Ambiguity in constraining the origin of ultramafic mafic bodies in
- 1127 the Archean crust of NW Scotland: Precambrian Research, v. 283, p. 89–105,
- 1128 doi:10.1016/j.precamres.2016.07.013.
- Johnson, T.E., Fischer, S., White, R.W., Brown, M., and Rollinson, H.R., 2012, Archaean intracrustal
- differentiation from partial melting of metagabbro-field and geochemical evidence from the
- 1131 central region of the Lewisian complex, NW Scotland: Journal of Petrology, v. 53, p. 2115–2138,
- 1132 doi:10.1093/petrology/egs046.
- 1133 Johnson, T.E., Kirkland, C.L., Gardiner, N.J., Brown, M., Smithies, R.H., and Santosh, M., 2019, Secular

- 1134 change in TTG compositions: Implications for the evolution of Archaean geodynamics: Earth
- 1135 and Planetary Science Letters, v. 505, p. 65–75, doi:10.1016/j.epsl.2018.10.022.
- 1136 Kamber, B.S., 2015, The evolving nature of terrestrial crust from the Hadean, through the Archaean,
- 1137 into the Proterozoic: Precambrian Research, v. 258, p. 48–82,
- 1138 doi:10.1016/j.precamres.2014.12.007.
- 1139 Kelly, N.M., Hinton, R.W., Harley, S.L., and Appleby, S.K., 2008, New SIMS U-Pb zircon ages from the
- 1140 Langavat Belt, South Harris, NW Scotland: Implications for the Lewisian terrane model: Journal
- 1141 of the Geological Society, v. 165, p. 967–981, doi:10.1144/0016-76492007-116.
- 1142 Kinny, P.D., and Friend, C.R.L., 1997, U-Pb isotopic evidence for the accretion of different crustal
- blocks to form the Lewisian Complex of northwest Scotland: Contributions to Mineralogy and
- 1144 Petrology, v. 129, p. 326–340, doi:10.1007/s004100050340.
- 1145 Kinny, P., Friend, C., and Love, G., 2005, Proposal for a terrane-based nomenclature for the Lewisian
- 1146 Gneiss Complex of NW Scotland: Journal of the Geological Society, v. 162, p. 175–186,
- 1147 doi:10.1144/0016-764903-149.
- 1148 Kisters, A.F.M., and Szilas, K., 2012, Geology of an Archaean accretionary complex The structural
- 1149 record of burial and return flow in the Tartoq Group of South West Greenland: Precambrian
- 1150 Research, v. 220–221, p. 107–122, doi:10.1016/j.precamres.2012.07.008.
- 1151 Klemme, S., Prowatke, S., Hametner, K., and Gunther, D., 2005, Partitioning of trace elements
- 1152 between rutile and silicate melts: Implications for subduction zones: Geochimica et
- 1153 Cosmochimica Acta, v. 69, p. 2361–2371, doi:10.1016/j.gca.2004.11.015.
- 1154 Kusky, T.M., Li, J., and Tucker, R.D., 2001, The Archean Dongwanzi Oceanic Crust and Mantle:
  1155 Science, v. 292, p. 1142–1146.
- 1156 Kusky, T.M., Zhi, X., Li, J., Xia, Q., Raharimahefa, T., and Huang, X., 2007, Chondritic osmium isotopic
- 1157 composition of Archean: Gondwana Research, v. 12, p. 67–76, doi:10.1016/j.gr.2006.10.023.

- Lahaye, Y., Arndt, N., Byerly, G., Chauvel, C., Fourcade, S., and Gruau, G., 1995, The influence of
  alteration on the trace-element and Nd isotopic compositions of komatiites: Chemical Geology,
  v. 126, p. 43–64.
- Lodders, K., 2003, Solar System Abundances and Condensation Temperatures of the Elements: The
  Astrophysical Journal, v. 591, p. 1220–1247, doi:10.1086/375492.
- 1163 Love, G.J., Friend, C.R.L., and Kinny, P.D., 2010, Palaeoproterozoic terrane assembly in the Lewisian
- 1164 Gneiss Complex on the Scottish mainland, south of Gruinard Bay: SHRIMP U-Pb zircon
- evidence: Precambrian Research, v. 183, p. 89–111, doi:10.1016/j.precamres.2010.07.014.
- 1166 Love, G.J., Kinny, P.D., and Friend, C.R.L., 2004, Timing of magmatism and metamorphism in the
- 1167 Gruinard Bay area of the Lewisian Gneiss Complex: Comparisons with the Assynt Terrane and
- implications for terrane accretion: Contributions to Mineralogy and Petrology, v. 146, p. 620–
- 1169 636, doi:10.1007/s00410-003-0519-1.
- 1170 Ma, Q., Xu, Y.G., Zheng, J.P., Sun, M., Griffin, W.L., Wei, Y., Ma, L., and Yu, X., 2016, High-Mg adakitic
- 1171 rocks and their complementary cumulates formed by crystal fractionation of hydrous mafic
- 1172 magmas in a continental crustal magma chamber: Lithos, v. 260, p. 211–224,
- 1173 doi:10.1016/j.lithos.2016.05.024.
- 1174 MacDonald, J.M., and Goodenough, K.M., 2013, The South Barra shear zone: A composite Inverian-
- 1175 Laxfordian shear zone and possible terrane boundary in the Lewisian Gneiss Complex of the Isle
- of Barra, NW Scotland: Scottish Journal of Geology, v. 49, p. 93–103, doi:10.1144/sjg2011-463.
- 1177 MacDonald, J.M., Goodenough, K.M., Wheeler, J., Crowley, Q., Harley, S.L., Mariani, E., and Tatham,
- 1178 D., 2015, Temperature-time evolution of the Assynt Terrane of the Lewisian Gneiss Complex of
- 1179 Northwest Scotland from zircon U-Pb dating and Ti thermometry: Precambrian Research, v.
- 1180 260, p. 55–75, doi:10.1016/j.precamres.2015.01.009.
- 1181 MacDonald, J.M., Wheeler, J., Harley, S.L., Mariani, E., Goodenough, K.M., Crowley, Q., and Tatham,

- 1182 D., 2013, Lattice distortion in a zircon population and its effects on trace element mobility and
- 1183 U-Th-Pb isotope systematics: Examples from the Lewisian Gneiss Complex, northwest Scotland:
- 1184 Contributions to Mineralogy and Petrology, v. 166, p. 21–41, doi:10.1007/s00410-013-0863-8.
- 1185 Mason, A.J., 2016, The Palaeoproterozoic anatomy of the Lewisian Complex, NW Scotland: evidence
- 1186 for two 'Laxfordian' tectonothermal cycles: Journal of the Geological Society, v. 173, p. 153–
- 1187 169, doi:10.1144/jgs2015-026.
- 1188 Mason, A.J., and Brewer, T.S., 2004, Mafic dyke remnants in the Lewisian Complex of the Outer
- 1189 Hebrides, NW scotland: A geochemical record of continental break-up and re-assembly:
- 1190 Precambrian Research, v. 133, p. 121–141, doi:10.1016/j.precamres.2004.04.001.
- 1191 Mason, A.J., Parrish, R.R., and Brewer, T.S., 2004a, U–Pb geochronology of Lewisian orthogneisses in
- the Outer Hebrides, Scotland: implications for the tectonic setting and correlation of the South
- Harris Complex: Journal of the Geological Society, v. 161, p. 45–54, doi:10.1144/0016-764902-
- 1194 140.
- 1195 Mason, A.J., Temperley, S., and Parrish, R.R., 2004b, New light on the construction, evolution and
- 1196 correlation of the Langavat Belt (Lewisian Complex), Outer Hebrides, Scotland: field,
- 1197 petrographic and geochronological evidence for an early Proterozoic imbricate zone: Journal of
- 1198 the Geological Society, v. 161, p. 837–848.
- 1199 McDonald, I., and Viljoen, K.S., 2006, Platinum-group element geochemistry of mantle eclogites: a
- 1200 reconnaissance study of xenoliths from the Orapa kimberlite, Botswana: Applied Earth Science,
- 1201 v. 115, p. 81–93, doi:10.1179/174327506X138904.
- 1202 McDonough, W.F., and Sun, S. s., 1995, The composition of the Earth: Chemical Geology, v. 120, p.
- 1203 223–253, doi:10.1016/0009-2541(94)00140-4.
- 1204 Moyen, J., and Laurent, O., 2018, Archaean tectonic systems : A view from igneous rocks: Lithos, v.
- 1205 302–303, p. 99–125, doi:10.1016/j.lithos.2017.11.038.

- 1206 Myers, J.S., and Lisle, R.J., 1971, Zones of abundant Scourie dyke fragments and their significance in
- 1207 the Lewisian Complex of Western Harris, Outer Hebrides: Proceedings of the Geologists'

1208 Association, v. 82, p. 365–377, doi:10.1016/S0016-7878(71)80015-9.

- 1209 O'Hara, M.J., 1961, Zoned ultrabasic and basic gneiss masses in the early lewisian metamorphic
- 1210 complex at scourie, Sutherland: Journal of Petrology, v. 2, p. 248–276,
- 1211 doi:10.1093/petrology/2.2.248.
- 1212 Ordóñez-calderón, J.C., Polat, A., Fryer, B.J., Appel, P.W.U., Gool, J.A.M. Van, Dilek, Y., and Gagnon,
- 1213 J.E., 2009, Geochemistry and geodynamic origin of the Mesoarchean Ujarassuit and Ivisaartoq
- 1214 greenstone belts , SW Greenland: Lithos, v. 113, p. 133–157, doi:10.1016/j.lithos.2008.11.005.
- 1215 Park, R.G., 2005, The Lewisian terrane model: a review: Scottish Journal of Geology, v. 41, p. 105–
- 1216 118, doi:10.1144/sjg41020105.
- Park, R.G., Stewart, A.D., and Wright, A.E., 2002, The Hebridean Terrane, *in* The Geology of
  Scotland,.
- 1219 Park, R.G., and Tarney, J., 1987, The Lewisian complex: a typical Precambrian high-grade terrain?
- 1220 Geological Society, London, Special Publications, v. 27, p. 13–25,
- 1221 doi:10.1144/gsl.sp.1987.027.01.03.
- 1222 Paulick, H., Bach, W., Godard, M., Hoog, J.C.M. De, Suhr, G., and Harvey, J., 2006, Geochemistry of
- abyssal peridotites (Mid-Atlantic Ridge , 15 ° 20 ' N , ODP Leg 209 ): Implications for fluid / rock
- interaction in slow spreading environments: Chemical Geology, v. 234, p. 179–210,
- 1225 doi:10.1016/j.chemgeo.2006.04.011.
- 1226 Peach, B.N., Horne, J., Gunn, A.G., and Clough, C.T., 1907, The Geological Structure of the North-
- 1227 West Highlands, *in* Memoir of the Geological Survey of Great Britain,.
- 1228 Pinheiro, M.A.P., Guice, G.L., and Magalhães, J.R., 2021, Archean–Ediacaran evolution of the Campos
- 1229 Gerais Domain- a reworked margin of the São Francisco paleocontinent (Brazil): Constraints

1230 from metamafic–ultramafic rocks: Geoscience Frontiers, p. 101201,

1231 doi:https://doi.org/10.1016/j.gsf.2021.101201.

1232 Polat, A., Frei, R., Appel, P.W.U., Dilek, Y., Fryer, B., Ordóñez-Calderón, J.C., and Yang, Z., 2008, The

- 1233 origin and compositions of Mesoarchean oceanic crust: Evidence from the 3075 Ma Ivisaartoq
- 1234 greenstone belt, SW Greenland: Lithos, v. 100, p. 293–321, doi:10.1016/j.lithos.2007.06.021.
- 1235 Rollinson, H., and Gravestock, P., 2012, The trace element geochemistry of clinopyroxenes from
- 1236 pyroxenites in the Lewisian of NW Scotland: Insights into light rare earth element mobility
- during granulite facies metamorphism: Contributions to Mineralogy and Petrology, v. 163, p.
- 1238 319–335, doi:10.1007/s00410-011-0674-8.
- 1239 Rollinson, H.R., and Windley, B.F., 1980, An archaean granulite-grade tonalite-trondhjemite-granite
- suite from scourie, NW Scotland: Geochemistry and origin: Contributions to Mineralogy and
- 1241 Petrology, v. 72, p. 265–281, doi:10.1007/BF00376145.
- 1242 Sandeman, H.A., and Ryan, J.J., 2008, The Spi Lake Formation of the central Hearne domain, western
- 1243 Churchill Province, Canada: an axial intracratonic continental tholeiite trough above the
- 1244 cogenetic Kaminak dyke swarm: Canadian Journal of Earth Sciences, v. 45, p. 745–767.
- 1245 Schaen, A.J., Cottle, J.M., Singer, B.S., Brenhin Keller, C., Garibaldi, N., and Schoene, B., 2017,
- 1246 Complementary crystal accumulation and rhyolite melt segregation in a late Miocene Andean
   1247 pluton: Geology, v. 45, p. 835–838, doi:10.1130/G39167.1.
- 1248 Shaw, R.A., Goodenough, K.M., Roberts, N.M.W., Horstwood, M.S.A., Chenery, S.R., and Gunn, A.G.,
- 1249 2016, Petrogenesis of rare-metal pegmatites in high-grade metamorphic terranes: A case study
- 1250 from the Lewisian Gneiss Complex of north-west Scotland: Precambrian Research, v. 281, p.
- 1251 338–362, doi:10.1016/j.precamres.2016.06.008.
- Sills, J.D., 1981, Geochemical studies of the Lewisian Complex of the western Assynt region, NW
   Scotland: University of Leicester.

- 1254 Sills, J.D., Savage, D., Watson, J. V., and Windley, B.F., 1982, Layered ultramafic-gabbro bodies in the
- 1255 Lewisian of northwest Scotland: geochemistry and petrogenesis: Earth and Planetary Science

1256 Letters, v. 58, p. 345–360, doi:10.1016/0012-821X(82)90085-1.

- 1257 Smithies, R.H., Ivanic, T.J., Lowrey, J.R., Morris, P.A., Barnes, S.J., Wyche, S., and Lu, Y., 2018, Two
- distinct origins for Archean greenstone belts: Earth and Planetary Science Letters, v. 487, p.
  106–116.
- 1260 Soldin, S.R., 1978, The tectonic evolution and geochemistry of the Lewisian Complex of North Harris:
- 1261 Imperial College of Science and Technology, University of London,
- 1262 doi:10.1017/CBO9781107415324.004.
- 1263 Stepanova, A., and Stepanov, V., 2010, Paleoproterozoic mafic dyke swarms of the Belomorian
- 1264 Province, eastern Fennoscandian Shield: Precambrian Research, v. 183, p. 602–616.
- 1265 Stern, R.J., 2005, Evidence from ophiolites, blueschists, and ultrahigh-pressure metamorphic
- 1266 terranes that the modern episode of subduction tectonics began in Neoproterozoic: Geology, v.
- 1267 33, p. 557–560.
- 1268 Stern, R.J., 2016, Is plate tectonics needed to evolve technological species on exoplanets?

1269 Geoscience Frontiers, v. 7, p. 573–580, doi:10.1016/j.gsf.2015.12.002.

- 1270 Stern, R.J., 2008, Modern-style plate tectonics began in Neoproterozoic time: An alternative
- 1271 interpretation of Earth's tectonic history: Special publication of the Geological Society of
- 1272 America, v. 440, p. 265–280.
- 1273 Stern, R.J., 2020, The Mesoproterozoic Single-Lid Tectonic Episode: Prelude to Modern Plate
- 1274 Tectonics: GSA Today, v. 30, p. 4–10, doi:https://doi.org/10.1130/GSATG480A.1.
- 1275 Sutton, J., and Watson, J.V., 1951, The pre-Torridonian metamorphic history of the Loch Torridon
- 1276 and Scourie areas in the northwest Highland, and its bearing on the chronological classification
- 1277 of the Lewisian: Quarterly Journal of the Geological Society, v. 106, p. 241–307.

1278	Szilas, K., Hinsberg, V.J. Van, Kisters, A.F.M., Hoffmann, J.E., Windley, B.F., Kokfelt, T.F., Scherstén, A.,
1279	Frei, R., Rosing, M.T., and Münker, C., 2013, Remnants of arc-related Mesoarchaean oceanic
1280	crust in the Tartoq Group of SW Greenland: Gondwana Research, v. 23, p. 436–451,
1281	doi:10.1016/j.gr.2011.11.006.
1282	Szilas, K., Van Hinsberg, V.J., Creaser, R.A., Kisters, A.F.M.M., Hinsberg, V. Van, and Kisters, A.F.M.M.,
1283	2014, The geochemical composition of serpentinites in the Mesoarchaean Tartoq Group, SW
1284	Greenland: Harzburgitic cumulates or melt-modified mantle? Lithos, v. 198–199, p. 103–116,
1285	doi:10.1016/j.lithos.2014.03.024.
1286	Szilas, K., Kelemen, P.B., and Bernstein, S., 2015, Peridotite enclaves hosted by Mesoarchaean TTG-
1287	suite orthogneisses in the Fiskefjord region of southern West Greenland: GeoResJ, v. 7, p. 22–
1288	34, doi:10.1016/j.grj.2015.03.003.
1289	Tang, M., Chen, K., and Rudnick, R.L., 2018, Archean upper crust transition from mafic to felsic marks
1290	the onset of plate tectonics: Science, v. 351, p. 372–375.
1291	Tarney, J., 1963, Assynt dykes and their metamorphism: Nature, v. 199, p. 672–674.
1292	Tarney, J., and Weaver, B.L., 1987, Mineralogy, petrology and geochemistry of the Scourie dykes:
1293	petrogenesis and crystallization processes in dykes intruded at depth: Geological Society,
1294	London, Special Publications, v. 27, p. 217–233, doi:10.1144/GSL.SP.1987.027.01.19.
1295	Taylor, R.J.M., Johnson, T.E., Clark, C., and Harrison, R.J., 2020, Persistence of melt-bearing Archean
1296	lower crust for > 200 m.y.— An example from the Lewisian Complex , northwest Scotland:
1297	Geology, v. 48, doi:10.1130/G46834.1/4906652/g46834.pdf.

- Teall, J.J.H., 1885, The metamorphosis of dolerite into hornblende-schist: Quarterly Journal of theGeological Society, v. 41.
- 1300 Watson, J., 1969, The Precambrian gneiss complex of Ness, Lewis, in relation to the effects of
- 1301 Laxfordian regeneration: Scottish Journal of Geology, v. 5, p. 269 LP 285,

1302 doi:10.1144/sjg05030269.

- Weaver, B.L., and Tarney, J., 1981, The Scourie Dyke Suite: petrogenesis and geochemical nature of
   the Proterozoic sub-continental mantle: Contributions to Mineralogy and Petrology1, v. 78, p.
- 1305 175–188.
- Wheeler, J., Park, R.G., Rollinson, H.R., and Beach, A., 2010, The Lewisian Complex: insights into deep
  crustal evolution: Geological Society, London, Special Publications, v. 335, p. 51–79,
  doi:10.1144/SP335.4.
- 1309 Whitehouse, M.J., 1990, An early-Proterozoic age for the Ness anorthosite, Lewis, Outer Hebrides:
- 1310 Scottish Journal of Geology, v. 26, p. 131–136.
- 1311 Whitehouse, M.J., and Bridgwater, D., 2001, Geochronological constraints on Paleoproterozoic
- 1312 crustal evolution and regional correlations of the northern Outer Hebridean Lewisian complex,

1313 Scotland: Precambrian Research, v. 105, p. 227–245.

- 1314 Whitehouse, M.J., and Kemp, A.I.S., 2010, On the difficulty of assigning crustal residence, magmatic
- 1315 protolith and metamorphic ages to Lewisian granulites: constraints from combined in situ U-Pb
- and Lu-Hf isotopes: Geological Society, London, Special Publications, v. 335, p. 81–101,
- 1317 doi:10.1144/SP335.5.
- de Wit, M.J., Hart, R.A., and Hart, R.J., 1987, The Jamestown Ophiolite Complex, Barberton mountain
- belt: a section through 3.5 Ga oceanic crust: Journal of African Earth Sciences, v. 6, p. 681–730,
   doi:10.1016/0899-5362(87)90007-8.
- 1321 Yaxley, G.M., Crawford, A.J., and Green, D.H., 1991, Evidence for carbonatite metasomatism in spinel
- 1322 peridotite xenoliths from western Victoria , Australia: Earth and Planetary Science Letters, v.
- 1323 107, p. 305–317.
- 1324